REGULAR MEETING MARCH 22, 2010

- 1. Minutes of the City Council Meeting, March 8, 2010.
- 2. Communication from the Mayor re: Capital Bond Request for FY2010, Order No. 10-1002472.
- 3. Communication from the Mayor re: Bond Request for the Sudbury Street area Sewer Expansion Project, Order No. 10-1002473.
- 4. Communication from the Mayor re: reappointments of Edward Clancy and Dennis Demers to the Conservation Commission for three year terms expiring March 5, 2013.
- 5. Communication from the Mayor re: reappointment of Linda Clark as Registrar of Voters for a term expiring April 1, 2013.
- 6. Communication from the Director of Public Facilities, John Ghiloni re: Renewal of Lease of Former Bigelow School, Order No. 08-1001774B, X-09-1002135.
- 7. Petition from Massachusetts Electric Co. and Verizon New England, Inc. to relocate P.22 and p.23 on Forest St. due to a city road widening project.
- 8. Petition from Massachusetts Electric Co. and Verizon New England, Inc. to install new P.48 45' ± west of existing P.48 and install intermediate P.47-50 120' ± west of existing P.47 for the purpose of moving P.48 out of the proposed future road entrance on Forest St.
- 9. Petition from Massachusetts Electric Co. and Verizon New England, Inc. to relocate P.35 and 37 3' \pm from present location to back of sidewalk due to a city road widening project on Forest St.
- 10. Communication from John Crowe Associates, Inc. re: Extension of Time for Sewer Connection Permit Boston Scientific Way, Order No. 09-1002136, X-06-1001093, X-04-100564.
- 11. Minutes, Planning Board, February 22, 2010.
- 12. Minutes, Traffic Commission, January 26, 2010.
- 13. CLAIMS:
 - A. Avneet Sawhney, 61 Robert Rd., residential mailbox claim 2(a)
 - B. Paula Oliveira, 10 Hardy Rd., residential mailbox claim 2(b)
 - C. Donna Coffin, 44 Ahlgren Dr., pothole or other road defect
 - D. Paul Bongiorno, 21 Susan Rd., pothole or other road defect
 - E. Baha Javid, 1 Stone Hill Rd., other property damage and/or personal injury

REPORTS OF COMMITTEES:

14. ORDERED:

ARBOR DAY PROCLAMATION

- *WHEREAS*, In 1872, J. Sterling Morton proposed to the Nebraska Board of Agriculture that a special day be set aside for the planting of trees, and
- *WHEREAS*, the holiday, called Arbor Day, was first observed with the planting of more than one million trees in the state of Nebraska, and
- WHEREAS, Arbor Day is now observed through the nation and the world, and
- *WHEREAS*, the Commonwealth of Massachusetts celebrates Arbor Day on the last Friday of the month of April, and
- *WHEREAS*, trees can reduce the erosion of our precious topsoil by wind and water, cut heating and cooling costs, moderate the temperature, clean the air, produce life-giving oxygen, and provide habitat for wildlife, and
- *WHEREAS,* trees are a renewable resource giving us paper, wood for our homes, fuel for our fires, and countless other wood products, and
- *WHEREAS*, trees in the City of Marlborough increase property values, enhance the economic vitality of business areas, and beautify our community.

NOW, THEREFORE, BE IT RESOLVED that the Marlborough City Council does hereby proclaim the last Friday of the month of April as Arbor Day in the City of Marlborough, and

BE IT FURTHER RESOLVED that the Marlborough City Council does hereby urge all citizens of Marlborough to celebrate Arbor Day by either planting a tree or maintaining existing trees to promote the well-being of this and future generations.Submitted by Councilor Seymour

UNFINISHED BUSINESS:

From Legislative and Legal Affairs Committee

- 15. Order No. 0910-1002396A Designation of a City Liaison to the Ethics Commission as required under MGL Chapter 268A, Section 29 which was referred back to Committee on February 22, 2010. The Legislative and Legal Affairs Committee reviewed the letter from the Division of Local Mandates of the State Auditor's Office to the Town of Westborough dated January 20, 2010 and the letter from the State Auditor to the State Ethics Commission dated January 21, 2010. Further, the Committee reviewed several state statutes pertinent to the Ethics Reform Law. Recommendation of the Legislative and Legal Affairs Committee is to approve 2-1, the designation of the Personnel Director as the City's liaison to the State Ethics Commission and to authorize President Vigeant to send a letter to the Ethics Commission in support of the State Auditor's correspondence dated January 21, 2010 for consideration of proposed changes to the Ethics Reform Law and implementation of the same. Councilor Ossing opposed.
- 16. Order No. 10-1002445 Transfer of a Portion of Municipal Property at the Westerly Wastewater Treatment Plant from Sewerage Purposes to Telecommunication Leasing and Construction Purposes. The Legislative and Legal Affairs Committee reviewed the letter dated February 4, 2010 from the City Solicitor, and the letter dated February 4, 2010 from Commissioner LaFreniere. The Committee also reviewed a revised version of the language for the order submitted by the Solicitor. Recommendation of the Legislative and Legal Affairs Committee is to approve 3-0 the orders as provided by the City Solicitor (see below). In summary, this requires two separate votes. The first vote to approve the transfer of the property to the control of the DPW for the purpose of leasing said property to Verizon Wireless for the construction of a cell tower. The second vote to authorize the Mayor to negotiate and enter into a lease with Verizon Wireless.
 - That the City Council of the City of Marlborough, having received the attached determination, A. page 10-3 of the February 8, 2010 agenda packet, made by the Commissioner of the Department of Public Works ("DPW") pursuant to MGL c. 40, §15A that a portion of municipal property located in the vicinity of the Westerly Wastewater Treatment Plant at 303 Boundary Street, currently under the DPW's care, custody, management and control for sewerage purposes, is no longer needed for such sewerage purposes, said portion of property being limited to a 50' by 50' compound area along with a 20' wide access and utility road connecting from Boundary Street and running thereto ("the Property"), all as depicted by Verizon Wireless on plans entitled, "Verizon Wireless, 400 Friberg Parkway, Westborough, MA 01581, Proposed 150' Monopole and Equipment Shelter with Cable Tray, Marlborough West, 303 Boundary Street, Marlborough, Massachusetts (Middlesex County)," most recently revised on February 23, 2010 and as may be further revised through the special permit process for the water supply protection district, NOW THEREFORE, said Property is hereby transferred, by a two-thirds vote of the City Council, to the DPW's care, custody, management and control for the municipal purposes of 1) a lease of the Property to Verizon Wireless, its parents, subsidiaries, affiliates, successors and assigns; and 2)

the construction by Verizon Wireless, its parents, subsidiaries, affiliates, successors and assigns, of a telecommunications tower and associated equipment shelter, as well as the access and utility road from Boundary Street.

B. That the City Council of the City of Marlborough, having voted to transfer the Property from sewerage purposes to the DPW's care, custody, management and control for telecommunications leasing and construction purposes, does hereby declare the Property to be available for disposition by lease pursuant to the provisions of M.G.L. c. 30B, §16(a), and further, does hereby authorize the Mayor, pursuant to MGL c. 40, § 3, to negotiate and enter into a lease with Verizon Wireless, its parents, subsidiaries, affiliates, successors and assigns, regarding the Property.

From Finance Committee

- 17. Order No. 10-1002442 Transfers \$22,082.00 from Fringes to DPW Streets Sick Leave Buy Back: The Finance Committee reviewed the Mayor's letter dated February 4, 2010 requesting the transfer of \$22,082.00 from the Fringes account to the DPW Streets sick leave buy back to cover an employee's retirement. Recommendation of the Finance Committee is to approve 5-0.
- 18. Order No. 10-1002458 Intra-Department Transfers in the DPW totaling \$57,390.00: The Finance Committee reviewed the Mayor's letter dated February 13, 2010 requesting four intra-department transfers listed below:
 - \$4,000.00 from Water Meter Reader to Water Department Interim Foreman
 - \$390.00 from Water Department Equipment Operator to Water Department Clothing Allowance
 - \$31,000.00 from Sewer Department Senior Chemist to Water Plant
 - \$22,000.00 from Water Department Equipment Operator to Water Plant

Recommendation of the Finance Committee is to approve 5-0.

From City Council

19. Order No. 10-1002161E - The request by Verizon Wireless, 400 Friberg Prkwy. Westborough, MA, for a Special Permit to install a monopole with a wireless communication facility at 303 boundary St., which is on land owned by the City of Marlborough adjacent to the Westerly Waste Water Treatment Plant.

Councilors present: Clancy, Pope

Other Councilors present: Delano and Vigeant; Also present: City Solicitor Rider

Applicants present: Atty. James Valeriani, Jeff Benway and Steve Russell

Councilor Pope entered into the record a communication from Atty. Valeriani which had been sent to members of the Committee and Council. The communication responded to the concerns of the previous Wireless Communications Committee meeting. It was agreed that a temporary easement would be sought NGrid for the driveway access. It was agreed that the plan, as presented, would be subject to Site Plan review approval. Analysis of the Flood Plain elevations were determined to be of no consequence to the project as proposed. Question concerning the burial of the utilities or the allowing of overhead wires entering the Site would be determined by the Site Plan Review Committee. The Mitigation Clause in the Conditions was stricken. The Viewshed Analysis for the new monopole location was entered into

to the record. The coverage map, existing and proposed, for the new location of the monopole was entered into the record. Lengthy discussion was held about the inclusion of the "Reporting Clause" in the conditions. The Applicant agreed that he would confer with his client and would be in communication with Solicitor Rider if there were to be changes. The entire Notice of Decision for Grant of Special Permit was read and minor changes, as determined during the reading, were agreed upon by all parties. **Recommendation of the Wireless Communication Committee is to approve the Permit as amended 2-0**.

20. Order No. 10-1002488 – Special Election Ward 4 City Council Seat. Recommendation of the City Council is to table until March 22, 2010.



CITY OF MARLBOROUGH OFFICE OF CITY CLERK Lisa M. Thomas 140 Main St. Marlborough, MA 01752 (508) 460-3775 FAX (508) 460-3723 MARCH 8, 2010

Regular meeting of the City Council held on Monday, MARCH 8, 2010 at 8:00 p.m. in City Council Chambers, City Hall. City Councilors present: Levy, Ossing, Pope, Vigeant, Delano, Ferro, Elder, Juaire, Seymour, Clancy and Landers. Meeting adjourned at 9:45 p.m.

ORDERED: That the minutes of the City Council Meeting February 22, 2010, FILE; adopted.

ORDERED: Now being the time set for the PUBLIC HEARING on the On the Application for Revised Special Permit from Attorney Gadbois, Sports Management Corp., to amend Special Permit to add a sixth rink, all were heard who wish to be heard, hearing recessed at 9:00 p.m.; adopted.

Councilors Present: Ossing, Vigeant, Pope, Levy, Delano, Ferro, Elder, Juaire, Seymour, Clancy, & Landers.

Councilor Juaire read a disclosure statement.

- ORDERED: At President Vigeant's request to recess at 9:00 PM and returned to open meeting at 9:02 PM, APPROVED; adopted.
- ORDERED: That, in order to reduce interest costs, the Treasurer with the approval of the Mayor is authorized to issue refunding bonds pursuant to Chapter 44, Section 21A of the Massachusetts General Laws to refund all or a portion of the outstanding amounts of the City's Municipal Purpose Loan of 1999 Bonds and Municipal Purpose Loan of 2001 Bonds, dated June 15, 1999 and June 15, 2001, respectively; that the refunding bonds shall be issued in an amount not to exceed \$18,000,000, in order to pay principal of, redemption premium, if any, and interest on the bonds to be refunded, and costs of issuance of the refunding bonds; and that the Treasurer is authorized to execute such documents, including, without limitation, a refunding trust agreement or escrow agreement with a bank or trust company, and to take any action as may be necessary or desirable to carry out this transaction. Further, the amount authorized by this loan order shall be reduced by any lump sum grant payment from the Massachusetts School Building Authority, refer to FINANCE COMMITTEE AND ADVERTISE; adopted.
- ORDERED: That the Capital Bond Request for FY2010, refer to BACK TO MAYOR FOR RECALCULATION & PRIORITIZATION; adopted.
- ORDERED: That the Bond request in the amount of \$4,000,000.00 for partial construction of the new sewer services in the Sudbury St. area, refer to BACK TO MAYOR TO PRIORITIZE WITH THE FORTY-EIGHT STREETS IN THE CAPITAL BOND PACKAGE; adopted.
- ORDERED: That the DPW Equipment Bond Authorization in the amount of \$1,236,280.00 to fund much needed equipment for DPW as an alternative to the transfer request of same, cross-reference Order No. 10-1002414, refer to FINANCE COMMITTEE; adopted.

- ORDERED: That pursuant to Chapter 44, section 31D of the General Laws of the Commonwealth of Massachusetts, which authorizes the City to incur liability and make expenditures for any fiscal year in excess of appropriation for snow and ice removal, the City Council of the City of Marlborough, upon the recommendation of the Mayor, approves expenditures of \$1,200,000.00 in excess of available appropriation for snow and ice removal for fiscal year 2010, refer to FINANCE COMMITTEE; adopted.
- ORDERED: That the transfer request in the amount of \$92,907.39 which moves funds from Insurance Proceeds Over 20K to Public Facilities Capital Outlay pertinent to damage to the Marlborough High School chillers, refer to FINANCE COMMITTEE; adopted. FROM: Acct. # 2700099-48470 \$92,907.39

Acct. # 2700099-48470 Insurance Over 20K TO: Acct. # 19300006-58467 Public Excilition

\$92,907.39

Public Facilities

ORDERED: That the Fire Department transfer request in the amount of \$51,003.96 which moves funds for sick leave buy back associated with an employee's retirement as follows: \$13,790.40 from Fringes to Fire Chief

\$13,137.60 from Fringes to SLBB

\$12,364.26 from Interest Ban to SLBB

\$11,711.70 from Undesignated Fund to SLBB

refer to FINANCE COMMITTEE: adopted.

					: 	TRANSFER	RE	QUEST			·		
	an an san s Se geografi	inn 199	ىلىيا بەتتارىپە مىز ئەتتىرى	FROM ACCO	DUNT	• • • • • • • • • • • • • • • • • • •	тс	ACCOUNT					
	LABLE	AM	OUNT	ORG CODE	OBJECT	ACCOUNT	AN	OUNT	ORG CODE	OBJECT	ACCOUNT	AM	OUNT
3AL	ANCE	:				DESCRIP	*				DESCRIP	AV/	NL
		:		· · · · · ·	General	Government	ŀ			Are	-		
							÷					-	
\$	154,750.95	\$	13,790.40	11990006	51500	Fringes	: \$	13,790.40	12200001	50130	Fire Chief	\$	36,983.72
		\$	13,137.60	11990006	51500	Fringes	-\$	13,137.60	12200003	51920	Sick Leave BB	\$	22,039.74
\$	378,123.00	\$	12,364.28	17520006	59254	Interest Ban	∃\$	12,364.26	12200003	51920	Sick Leave BB	Ξ\$	-
\$	2,569,650.00	\$	11,711.70	10000	35900	Undesignated Fund	\$	11,711.70	12200003	51920	Sick Leave BB		
					•		: \$	51,003.96	· · · ·			•	
Rea	son: To fund	ben	efits associa	ated with em	ployees	retirement.	. *	0.,000.00					

ORDERED: That the transfer request in the amount of \$37,500.00 which moves funds from Undesignated to Open Space Stabilization for the purpose of moving the City's wireless antennae receipts for FY2009, refer to **FINANCE COMMITTEE**; adopted. FROM: Acct. # 10000-35900 \$37,500.00 Undesignated Funds TO: Acct. # 83600-32918 \$37,500.00 Stabilization – Open Space ORDERED: That the transfer request in the amount of \$12,239.06 which moves funds from Firefighter to Gross OT to fund coverage for an injured employee, refer to FINANCE COMMITTEE; adopted.

FROM:	
Acct. # 12200001-50450	\$12,239.06
Firefighter	
TO:	
Acct. # 12200003-51300	\$12,239.06
Gross Overtime	
ORDERED: That the Weights and Measures transfe	er request in the amount of \$300.00 which
moves funds from Contract Services to Instate	Travel to fund the cost of projected travel,
refer to FINANCE COMMITTEE; adopted.	
FROM:	
Acct. # 12440004-53140	\$300.00
Contract Services	
TO:	
Acct. # 12440006-57100	\$300.00
Instate Travel	

ORDERED: That the DPW transfer request in the amount of \$43,000.00 which moves funds from Undesignated for multiple emergency repair incidents as detailed in the attached documentation, refer to FINANCE COMMITTEE; adopted.

			CITYOF	MARLBOROUGH		•
	i n		BUDGET	TRANSFERS		
	DEPT: PU	BLIC WORKS			FISCAL YEAR: 2010	
		FROM ACCOUNT:			TO ACCOUNT:	
Available Balance	Amount	Org Code Object	Account Description:	Amount	Org Code Object Account Description:	Available Balance
\$2,569,650	\$18,000.00	10000 35900	Undesigned Fund	\$18,000	61090003 51310 Overtime - W & S	\$27,419
	Reason:				Emergency incidents have stressed this account to the point where additional funds are needed. Note: This account was heavily impacted by the Bolton St. and Hosmer St. main breaks.	
\$2,569,650	\$3,500.00	10000 35900	Undesigned Fund	\$3,500	60080003: 51380 OT W/S Police	\$0
	Reason:				Heavy demand placed on account due to numerous main and service leaks. Note: account is used in conjunction with Water Police OT account.	
\$2,569,650	\$10,000.00	10000 35900	Undesigned Fund	\$10,000	61090006; 54620 Maint. Trench	\$508
	Reason:	: 	; ;	-	Needed to resurface numerous W&S tranches. Extensive water main and service breaks over winter.	
\$2,569,650	\$5,000.00	10000 35900	Undesigned Fund	\$5,000	61090006 55710 Water Maint	\$1,946
•	Reason:	·	1	-	Extensive number of service/main break repairs	-
\$2,569,650	\$1,500.00	10000 35900	Undesigned Fund	\$1,500	61090006 52467 R & M Water	\$1,454
1	Reason:				Extensive number of service/main break repairs	-
\$2,569,650	\$5,000.00	<u>'10000 35900</u>	Undesigned Fund	\$5.000	61090006 55750 Water Service Const.	\$110
	Reason:			-	Extensive number of service/main breaks repairs	-
Totais	\$43,000.00			\$43,000		

ORDERED: That the DPW transfer request in the amount of \$44,450.00 to supplement funding in certain accounts out of other accounts that have anticipated surplus funding as detailed in the attached documentation, refer to FTNANCE COMMITTEE; adopted. CITY OF MARLBOROUGH BUDGET TRANSFERS --

	detaned		MARLBOROUGH	· •	;
	DEPT	PUBLIC WORKS		FISCAL YEAR: 2010	
		FROM ACCOUNT:		TO ACCOUNT:	
Aveilable Balance	Amount	Org Code Object Account Description:	Amount	Org Code Object Account Description:	Available Balance
\$58,882	\$2,200.0	0 60080001 50890 Sr. Chemist	\$2,200	14001303 51470 Interim Foreman-Streets	\$1,159
	Reason:	Funds available due to retirement	· · · ·	Higher than expected use of this line item due to early retirement.	· · · · · · · · · · · · · · · · · · ·
\$232,368	\$2,000.0	0 61090001 50740 Equipment Operator	\$2,000	14001305 55310 Highway Constr. Mater Streets	\$1,752
-				Estimated additional funding needed to address	· · · · · · · · · · · · · · · · · · ·
	Reason:	Funds available due to Workman's Comp Injuries		post-winter repairs to streets city wide.	(
\$58,882	\$1,800.0	0 60080001 50890 Sr. Chemist	\$1,800	14001305 55310 Highway Constr. Mater Streets	\$1,752
	Reason:	Funds available due to retirement		Estimated additional funding needed to address post-winter repairs to streets city wide.	2
\$232,368	\$10,000.0		\$10,000	14001306 55440 Drain Maint-Streets	\$13,617
	· · · · · · · · · · · · · · · · · · ·			Streets	
	Reason:	Funds available due to Workman's Comp injuries		Estimated additional funding needed to address a number of drainage system repairs.	
\$29,096	\$1,500.0	0 181090001 50680 General Foreman	\$1,500	14001503 51470 Interim Foreman - Forestry, Parks & Cemetaries	\$4,332
	Reason:	Funds available due to resignation		Higher than expected use of this line item due to extended recuperation from surgery.	
	neason.				·. ·
\$77,494	\$10,000.0	0 14001101 50710 Engin. Junior Civil Engin.	\$10,000	14001303 51310 Overtime - Streets	\$5,685
	Reason:	Funds available due to resignation		Projected cost to complete FY-10	: . . :
Available Balance	Amount	Org Code Object Account Description:	Amount	Org Code Object Account Description:	Aveilabie Balance
	Amount		Amoun		Jaanoo
\$232,368	\$3,000.0	0 61090001 50740 Equipment Operator	\$3,000	14001503 51310 Overtime-Forestry, Parks & Cemeteries	\$2,104
:	Reason:	Funds available due to Workman's Comp injuries		Projected cost to complate FY-10	· ·
					·
\$58,882	\$2,000.0	00 60080001 50890 Sr. Chemiat	\$2,000	14001503 51310 Overtime-Forestry, Parks & Cemeterles	\$2,104
:	Reason:	Funds available due to retirement		Projected cost to complete FY-10	
\$232,368	\$5,000.0	00 61090001 50740 Equipment Operator	\$5,000	14001305 55310 Highway Constr. Mater. Streets	\$1,752
:	Reason: Reason:	Funds available due to Workman's Comp Injuries	-	Repair of roadway deficiencies in various wards	
\$29,096	\$1,200.0	00: <u>(61090001 50680 General Foreman</u>	\$1,200	14001305 55310 Highway Constr. Mater. Streets	\$1,752
	Reason:	Funds available due to resignation		Repair of roadway deficiencies in various wards	
\$29,096	\$4,000.0	00 ⁶ 61090001 50680 General Foreman	\$4,000	61090008 55720 Hydrant Maint.	\$2,124
	Reason:	Funds available due to resignation	: 	Additional monles needed to maintain hydrants	

	IN CITY C	COUNCIL		ARLBOROUGH	MARCH 8, 20	010 /5
	DEPT: PU	BLIC WORKS			FISCAL YEAR: 2010	
A!/		FROM ACCOUNT:			TO ACCOUNT:	Available
Available Balance	Amount	Org Code Object	Account Description:	Amount	Org Code Object Account Description:	Balance
\$77,494	\$1,500.00	<u>*14001101</u> 50710	Engin Junior CMI Engin.	\$1,500	14001103 51310 Engin - Overtime Regular	\$76
					Multiple roadway and water replacement contracts will be active Spring 2010 - \$1,500 equates to 34 hours at the inspectors	
	Reason:	Funds available due to	resignation		overtime rate	й. Эл
\$77,494	\$250.00	14001101 50710	Engin Junior Civil Engin.	\$250	14001104 53150 Advertising	\$0
	Reason:	Funds available due to	resignation		Additional funding equates to two (2) newspaper adventisements for roadway and water projects.	

ORDERED: That the DPW transfer in the amount of \$14,000.00 which moves funds from Undesignated to OT-Forestry, Parks and Cemeteries to meet the projected OT costs for the remainder of FY2010, refer to FINANCE COMMITTEE; adopted. FROM:

Acct. # 10000-35900 Undesignated Funds TO:

Acct. # 14001503-51310

\$14,000.00

\$14,000.00

Overtime-Forestry, Parks, & Cemeteries

- ORDERED: That the Water Conservation Grant awarded to DPW in the amount of \$38,000.00 from the Department of Environmental Protection which provides funding for the purchase of a data-logger as noted in MGL, Chapter 44, Section 53A, funds are to be used for the purposes outlined, refer to FINANCE COMMITTEE; adopted.
- ORDERED: That the FY2010 State 911 Department Training Grant awarded to the Police Department in the amount of \$14,574.00 from the Executive Office of Public Safety and Security which provides funding for training expenses as noted in MGL, Chapter 44, Section 53A, funds are to be used for the purposes outlined, refer to FINANCE COMMITTEE; adopted.
- ORDERED: That the FY2010 State 911 Department Support and Incentive Program Grant awarded to the Police Department in the amount of \$84,195.00 from the Commonwealth of Massachusetts which provides funding for the purchase of a new fire alarm receiving and alerting system, equipment integration costs and public safety dispatcher salaries as noted in MGL, Chapter 44, Section 53A, funds are to be used for the purposes outlined, refer to FINANCE COMMITTEE; adopted.
- ORDERED: That the Traffic Enforcement and Equipment Grant awarded to the Police Department in the amount of \$13,000.00 from the Office of Public Safety and Security for the purpose of traffic enforcement OT as well as the purchase of traffic enforcement equipment as noted in MGL, Chapter 44, Section 53A, funds are to be used for the purposes outlined, refer to FINANCE COMMITTEE; adopted.
- ORDERED: That the appointment of George Stein to the Planning Board to serve the remainder of Mr. Hanson's term which expires February 6, 2012, refer to **PERSONNEL COMMITTEE**; adopted.
- ORDERED: That the Communication from Council President Vigeant re: Special Election Ward Four Council Seat, **TABLED UNTIL MARCH 22, 2010**; adopted.

- ORDERED: That the Communication from City Solicitor, Donald Rider re: Special Permit, Verizon Wireless, 303 Boundary St. in proper legal form, Order No. 09/10-1002161E, be moved to **REPORTS OF COMMITTEE**; adopted.
- ORDERED: That the communication from the Planning Board re: amendment to the Sign Ordinance, refer to LEGISLATIVE AND LEGAL AFFAIRS COMMITTEE; adopted.
- ORDERED: That the minutes, Board of Assessors meeting, February 25, 2010, FILE; adopted.
- ORDERED: That the minutes, Planning Board, January 25 & February 8, 2010, FILE; adopted.
- ORDERED: That the following CLAIMS, refer to the LEGAL DEPARTMENT; adopted.
 - A. Frida Silva, 72 Millham St., residential mailbox claim 2(b)
 - B. Heather Flaherty, 2 Hayden Ln., Shrewsbury., pothole or other road defect
 - C. Carmelo Echevarria, 165 Collins Dr., pothole or other road defect
 - D. Sandra DeOliveira, 60 Mosher Ln., additional documentation re: Claim Number M09GL55896
 - E. Krishna Ramachandra, 480 Farm Rd., other property damage and/or personal injury

Reports of Committees:

Councilor Seymour reported the following out of the Legislative and Legal Affairs Committee:

Order No. 0910-1002396A – Designation of a City Liaison to the Ethics Commission as required under MGL Chapter 268A, Section 29 which was referred back to Committee on February 22, 2010. The Legislative and Legal Affairs Committee reviewed the letter from the Division of Local Mandates of the State Auditor's Office to the Town of Westborough dated January 20, 2010 and the letter from the State Auditor to the State Ethics Commission dated January 21, 2010. Further, the Committee reviewed several state statutes pertinent to the Ethics Reform Law. Recommendation of the Legislative and Legal Affairs Committee is to approve 2-1, the designation of the Personnel Director as the City's liaison to the State Ethics Commission and to authorize President Vigeant to send a letter to the Ethics Commission in support of the State Auditor's correspondence dated January 21, 2010 for consideration of proposed changes to the Ethics Reform Law and implementation of the same. Councilor Ossing opposed.

Order No. 10-1002445 – Transfer of a Portion of Municipal Property at the Westerly Wastewater Treatment Plant from Sewerage Purposes to Telecommunication Leasing and Construction Purposes. The Legislative and Legal Affairs Committee reviewed the letter dated February 4, 2010 from the City Solicitor, and the letter dated February 4, 2010 from Commissioner LaFreniere. The Committee also reviewed a revised version of the language for the order submitted by the Solicitor. Recommendation of the Legislative and Legal Affairs Committee is to approve 3-0 the orders as provided by the City Solicitor (see below). In summary, this requires two separate votes. The first vote to approve the transfer of the property to the control of the DPW for the purpose of leasing said property to Verizon Wireless for the construction of a cell tower. The second vote to authorize the Mayor to negotiate and enter into a lease with Verizon Wireless.

- 1. That the City Council of the City of Marlborough, having received the attached determination, page 10-3 of the February 8, 2010 agenda packet, made by the Commissioner of the Department of Public Works ("DPW") pursuant to MGL c. 40, §15A that a portion of municipal property located in the vicinity of the Westerly Wastewater Treatment Plant at 303 Boundary Street, currently under the DPW's care, custody, management and control for sewerage purposes, is no longer needed for such sewerage purposes, said portion of property being limited to a 50' by 50' compound area along with a 20' wide access and utility road connecting from Boundary Street and running thereto ("the Property"), all as depicted by Verizon Wireless on plans entitled, "Verizon Wireless, 400 Friberg Parkway, Westborough, MA 01581, Proposed 150' Monopole and Equipment Shelter with Cable Tray, Marlborough West, 303 Boundary Street, Marlborough, Massachusetts (Middlesex County)," most recently revised on February 23, 2010 and as may be further revised through the special permit process for the water supply protection district, NOW THEREFORE, said Property is hereby transferred, by a two-thirds vote of the City Council, to the DPW's care, custody, management and control for the municipal purposes of 1) a lease of the Property to Verizon Wireless, its parents, subsidiaries, affiliates, successors and assigns; and 2) the construction by Verizon Wireless, its parents, subsidiaries, affiliates, successors and assigns, of a telecommunications tower and associated equipment shelter, as well as the access and utility road from Boundary Street.
- 2. That the City Council of the City of Marlborough, having voted to transfer the Property from sewerage purposes to the DPW's care, custody, management and control for telecommunications leasing and construction purposes, does hereby declare the Property to be available for disposition by lease pursuant to the provisions of M.G.L. c. 30B, §16(a), and further, does hereby authorize the Mayor, pursuant to MGL c. 40, § 3, to negotiate and enter into a lease with Verizon Wireless, its parents, subsidiaries, affiliates, successors and assigns, regarding the Property.

Councilor Ossing reported the following out of the Finance Committee:

Order No. 10-1002442 — Transfers \$22,082.00 from Fringes to DPW Streets Sick Leave Buy Back: The Finance Committee reviewed the Mayor's letter dated February 4, 2010 requesting the transfer of \$22,082.00 from the Fringes account to the DPW Streets sick leave buy back to cover an employee's retirement. Recommendation of the Finance Committee is to approve 5-0.

Order No. 10-1002458 — Intra-Department Transfers in the DPW totaling \$57,390.00: The Finance Committee reviewed the Mayor's letter dated February 13, 2010 requesting four intra-department transfers listed below:

- \$4,000.00 from Water Meter Reader to Water Department Interim Foreman
- \$390.00 from Water Department Equipment Operator to Water Department Clothing Allowance
- \$31,000.00 from Sewer Department Senior Chemist to Water Plant
- \$22,000.00 from Water Department Equipment Operator to Water Plant

Recommendation of the Finance Committee is to approve 5-0.

Councilor Clancy reported the following out of the Wireless Communications Committee:

Order No. 10-1002161E - The request by Verizon Wireless, 400 Friberg Prkwy. Westborough, MA, for a Special Permit to install a monopole with a wireless communication facility at 303 boundary St., which is on land owned by the City of Marlborough adjacent to the Westerly Waste Water Treatment Plant.

Councilors present: Clancy, Pope

Other Councilors present: Delano and Vigeant; Also present: City Solicitor Rider

Applicants present: Atty. James Valeriani, Jeff Benway and Steve Russell

Councilor Pope entered into the record a communication from Atty. Valeriani which had been sent to members of the Committee and Council. The communication responded to the concerns of the previous Wireless Communications Committee meeting. It was agreed that a temporary easement would be sought NGrid for the driveway access. It was agreed that the plan, as presented, would be subject to Site Plan review approval. Analysis of the Flood Plain elevations were determined to be of no consequence to the project as proposed. Question concerning the burial of the utilities or the allowing of overhead wires entering the Site would be determined by the Site Plan Review Committee. The Mitigation Clause in the Conditions was stricken. The Viewshed Analysis for the new monopole location was entered into to the record. The coverage map, existing and proposed, for the new location of the monopole was entered into the record. Lengthy discussion was held about the inclusion of the "Reporting Clause" in the conditions. The Applicant agreed that he would confer with his client and would be in communication with Solicitor Rider if there were to be changes. The entire Notice of Decision for Grant of Special Permit was read and minor changes, as determined during the reading, were agreed upon by all parties. Recommendation of the Wireless Communication Committee is to approve the Permit as amended 2-0. Further, a motion by Councilor Pope to request a "Suspension of the Rules to refer the matter to the City Solicitor to be place in Proper Form" at the 3/8/2010 City Council meeting was made and seconded by the Chair 2-0.

ORDERED: That the appointment of Mr. Ricky Plummer to the position of Fire Chief, APPROVED; adopted.

Yea: 11 -Nay: 0

Yea: Delano, Ferro, Elder, Juaire, Seymour, Clancy, Landers, Ossing, Pope, Vigeant & Levy

ORDERED: There being no further business, the regular meeting of the City Council is herewith adjourned at 9:45 p.m.; adopted.

8



City of Marlborough Office of the Mayor

Nancy E. Steve MAYOR

Kitsta I. Holmi EXECUTIVE AIDE Katherine M. Kimber EXECUTIVE SECRETARY

140 Main Street Marlborough, Massachusetts 01752 Tel. (508) 460-3770 Facsimile (508) 460-3698 TDD (508) 460-3610

March 17, 2010

Arthur G. Vigeant, President Marlborough City Council City Hall 140 Main Street Marlborough, MA 01752

RE: Capital Bond Package

Honorable President Vigeant and Councilors:

As requested at the March 8, 2010 City Council meeting, I am resubmitting for your consideration the attached FY2010 Capital Improvement Plan.

Enclosed is an estimated schedule for the proposed roadway projects as well as a list of streets categorized by their Pavement Condition Index (PCI). Please note, the lower the PCI, the higher the priority for reconstruction. If projects were prioritized solely on the PCI, the majority of projects would fall within three wards. In submitting the attached request, the goal was equitable distribution of projects among the seven wards.

While I understand that this is a large request, the Capital Improvement submittal represents priorities as established by the Capital Team. It was and remains my expectation that during the Finance Committee review process, we will have an open and frank discussion on appropriations for these much needed projects and equipment. Last year we submitted an abbreviated capital request; we believe that we must now address these significant needs within the City.

The Capital Team and I look forward to meeting with the Finance Committee to discuss the attached proposal. Please advise if there is any additional information that is needed in order to facilitate your discussions.

As always, please feel free to call with any questions or concerns.

Sincerely.

aus

Nancy E. Stevens Mayor

Enclosures



CAPITAL BUDGET

FISCAL 2010

DEPARTMENTAL EQUIPMENT

	Asphalt Zipper	NEW			109,000
			Public Works Equipment Subtotal		109,000
PUBLI	C FACILITIES				
	Vehicle	NEW	Ford Ranger	\$	18,000
			Public Facilities Equipment Subtotal	\$	18,000
POLIC	<u>E</u>				
	Two (2) Unmarked Police Vehicles 1999 Ford Taurus 2000 Ford Taurus	Replace 50,100 miles 64,400 miles		\$	49,000
			Police Equipment Subtotal	\$	49,000
FIRE D	EPARTMENT				
	1997 Ford Expedition 1999 Chevrolet Suburban	Replace 93,100 79,900	Ford Expedition Chevrolet 3/4 ton pickup, 4WD, 4 door	\$ \$	32,030 31,474
OTHER	b		Fire Equipment Subtotal	\$	63,504
	-	-			
	Code Enforcement 1999 Chevy Lumina	Replace 75,000	Fusion SE 4 cyl.	\$	16,195
	Veterans 1995 Ford Crown Victoria	Replace 80,000	Fusion SE 6 cyl.	\$	17,695
	Information Technology	NEW	Ford Escape	\$	21,994
			Other Equipment Subtotal	\$	55,884
<u>SCHOO</u>	DLS				
District W Instructional Technology 5 - Interactive Whiteboards for High School (\$25,000) 5 - Interactive Whiteboards for Grades 4-7 School (\$25,000) 20 - Ceiling-mounted projectors for High School (\$40,000) 20 - Ceiling-mounted projectors for 4-7 Grades School (\$40,000) 5 - Ceiling-mounted projectors for Richer School (\$10,000) 5 - Ceiling-mounted projectors for Kane School (\$10,000)					150,000
			Schools Subtotal	\$	150,000
		44s7(9)Total Five Year Equipment Bond	\$	445 388

.

PUBLIC WORKS

44s7(9)Total Five Year Equipment Bond \$ 445,388

04



IN CITY COUNCIL

Marlborough, MA March 8, 2010

ORDERED:

That the sum of \$445,388 (four hundred forty five thousand three hundred eighty eight) dollars be and is hereby appropriated for departmental equipment.

That to meet said appropriations, the Comptroller/Treasurer, with the approval of the Mayor, is hereby authorized to issue bonds or notes of the City of Marlborough in the amount of \$ 445,388.

Pursuant to the provisions of Chapter 44, Section 7 (9) of the Massachusetts General Laws as amended, each issue of such bonds or notes shall be payable in not more than five (5) years from its date of issue.

25

Streets and Sidewalks

RECONSTRUCTION

Baldwin Ave. (entire length)		\$	190,000
Berkeley Street (entire length)		\$	110,000
Belmont Street (entire length)		\$	11,000
Blossum Lane		\$	250,000
Bolton Street (Main to Union)		\$	840,000
Cortland Drive		\$	105,000
Ellis Ave. (entire length)		\$	75,000
Ferrecchla Drive (entire length)		\$	380,000
First Road (entire length)		\$	100,000
Fontaine Street (entire length)		\$	330,000
Gano Road		\$	120,000
Gates Ave. (entire length)		\$	50,000
Girard Street (entire length)		\$	135,000
Greenwood Street (lower)		\$	120,000
Greendale Street		\$	120,000
Hudson Street (Bolton to Boston Scientific Dr.)		\$	200,000
Kosmas Street (entire length)		\$	470,000
Lodi Road (upper)		\$	140,000
MacQuarrie Drive (entire length)		\$	110,000
Masciarelli Drive (entire length)		\$	95,000
Maple Terrace (entire length)		\$	50,000
McIntosh Drive		\$	75,000
Mountain Ave. (entire length)		\$	60,000
Queens View Road (entire length)		\$	110,000
Raffaele Road (entire length)		\$	300,000
Richard Road (entire length)		\$	215,000
Royce Road		\$	-
Russet Lane		\$	185,000
Shawmut Avenue		э \$	90,000
Simpson Road (southerly end)			370,000
Summit Ave.		\$	350,000
Summer Street (entire length)		\$	230,000
Washington Street (remaining portion)		\$	470,000
Wayside Inn Road		\$	400,000
-		\$	350,000
West Hill Road (entire length)		\$	500,000
Wood Road	Orthogo	\$	185,000
	Subtotal	\$	7,891,000
OVERLAY			
Ediphoro Street (Maple St. to Church St.)		•	450.000
Edinboro Street (Maple St. to Church St.)	Outstatel	\$	150,000
	Subtotal	\$	150,000
PAVING SCHOOLS			
Freeman School		¢	100.000
High School (Poirier Drive)		\$	100,000
Middle School		\$	440,000
Middle Sciool	Subécéni	\$	300,000
	Subtotal	\$	840,000
CRACK SEALING			
Various Streets		\$	100,000
	Subtotal	\$	100,000
		*	100,000

 \mathcal{L}_{6}

.

OTHER STREET CONSTRUCTION

Farm Road (Right-of-Way)	\$	100,000
East Maln Street (Right-of-Way)	\$	60,000
Maple Street (Right-of-Way)	\$	145,000
Miles Standlsh Drainage/Subdrainage (Girard to end-water tank)	\$	145,000
Elm Street over Millham Brook - Culvert Replacement/Extension		
Hemenway Street Extension over Brook - Cutvert Replacement	\$	100,000
Old Charter Road - Drainage Improvements	\$	15,000
Brigham Street - Drainage Improvements (#200 to Mill Street)	Ś	40,000
Bolton Street Culvert Replacement	\$	150,000
Subtotal	\$	905,000
44s7(5) Total Ten Year Street Bon	d\$	9,886,000
SIDEWALK CONSTRUCTION AND REPAIR		
Concord Road (Ghiloni Park to Sudbury Street)	\$	900.000
Various Sidewalks	Š	200,000
	· · ·	,

-		\$ 200,000
	44s7(6) total Five Year Sidewalk Bond	\$ 1,100,000

IN CITY COUNCIL

Marlborough, MA March 8, 2010

Ly

ORDERED:

That the sum of \$9,886,000 (nine million eight hundred eighty six thousand) dollars be and is hereby appropriated for street construction.

That to meet said appropriations, the Comptroller/Treasurer, with the approval of the Mayor, is hereby authorized to issue bonds or notes of the City of Marlborough in the amount of \$9,886,000.

Pursuant to the provisions of Chapter 44, Section 7 (5) of the Massachusetts General Laws as amended, each issue of such bonds or notes shall be payable in not more than ten (10) years from its date of issue.

Zz



IN CITY COUNCIL

Marlborough, MA February 11, 2008

ORDERED:

That the sum of \$1,100,000 (one million one hundred thousand) dollars be and is hereby appropriated for sidewalk construction.

That to meet said appropriations, the Comptroller/Treasurer, with the approval of the Mayor, is hereby authorized to issue bonds or notes of the City of Marlborough in the amount of \$1,100,000.

Pursuant to the provisions of Chapter 44, Section 7 (6) of the Massachusetts General Laws as amended, each issue of such bonds or notes shall be payable in not more than five (5) years from its date of issue.

 \mathcal{L}_{q}

SEWERS

SEWER MAINS		
	\$	300,000
Country Lane -Replacement of Pump Station	\$	70,000
Hosmer Street - Replace Generator at Pump Station	\$	435,00 0
Homser Street - Replace Force Main (approx. 2900 LF)	\$	330,000
Bolton Street - Replace Force Main (approx. 2200 LF)	\$	250,000
I & I Investigation for East and West Plant Gravity Sewers Sanitary Sewer at Ghiloni Park Building (Parks)	\$	45,000
	Subtotal \$	1, 430,000
EASTERLY WASTEWATER TREATMENT PLANT		
	\$	30,000
Nitrification Return/Waste Pump - Replace	\$	25,000
Secondary Retum/Waste Pump - Replace Install two in-line Muffin Monsters in Primary Sludge line	\$	50,000
	Subtotal \$	105,000
	44s8(15) Total 30 Year Sewer Bond \$	1,535,000

WATER

Water Meters	\$	200,000
44s8(7A) Total Ten Year Water Meter Bond	\$	200,000
	•	
Replace Lead Services (various locations)	\$	920,000
Replace Plastic Services (Evelina, Bergeron, Ahlgren Area)	\$	500,000
Bolton Street (additional funding required)	\$	506,000
Russell Street (Replace 16" water main; Pleasant to Mechanic)	\$	1,200,000
Route 85 (Replace 6" with 8" water main, phase 2)	\$	200,000
Broad Street (Clean and Line Lincoln to W. Main; Replace lead services)	\$	165,000
Northborough Road West (Remove 6" AC (1000'); Services to 16" Main)	\$	50,000
Hydrant Replacement (various locations-estimated 70 hydrants)	\$	175,000
44s8(5) Total 40 Year Water Bonds	\$	3,716,000

4

ها ک



IN CITY COUNCIL

Marlborough, MA March 8, 2010

ORDERED:

That the sum of \$1,535,000 (one million five hundred thirty five thousand) dollars be and is hereby appropriated for sewer construction.

That to meet said appropriations, the Comptroller/Treasurer, with the approval of the Mayor, is hereby authorized to issue bonds or notes of the City of Marlborough in the amount of \$ 1,535,000.

Pursuant to the provisions of Chapter 44, Section 8 (15) of the Massachusetts General Laws as amended, each issue of such bonds or notes shall be payable in not more than thirty (30) years from its date of issue.

ارك



IN CITY COUNCIL

Marlborough, MA March 8, 2010

ORDERED:

That the sum of \$200,000 (two hundred thousand) dollars be and is hereby appropriated for water meters.

That to meet said appropriations, the Comptroller/Treasurer, with the approval of the Mayor, is hereby authorized to issue bonds or notes of the City of Marlborough in the amount of \$ 200,000.

Pursuant to the provisions of Chapter 44, Section 8 (7A) of the Massachusetts General Laws as amended, each issue of such bonds or notes shall be payable in not more than ten (10) years from its date of issue.

212



IN CITY COUNCIL

Marlborough, MA March 8, 2010

ORDERED:

That the sum of \$3,716,000 (three million seven hundred sixteen thousand) dollars be and is hereby appropriated for water main construction.

That to meet said appropriations, the Comptroller/Treasurer, with the approval of the Mayor, is hereby authorized to issue bonds or notes of the City of Marlborough in the amount of \$ 3,716,000.

Pursuant to the provisions of Chapter 44, Section 8 (5) of the Massachusetts General Laws as amended, each issue of such bonds or notes shall be payable in not more than thirty (40) years from its date of issue.

 2_{13}

·

RECREATION

Ghiloni Park Improvements Track Paving (\$126,000)	\$	614,000
Driveway (from park entrance to exit) (\$110,000) Roadway&Sidewalk (Upper P. Lot South to Fire Station-1500')(\$328,000) Walkway (Softball Field to 1/2 of soccer field by track-850LF)) (\$50,000)		
Memorial Beach Improvements Resuface parking lot (\$75,000) Upgrade/resurface walkway (\$10,000) Drainage improvements to parking lot (\$30,000) Replace fencing (\$100,000) Landscaping improvements (\$30,000) Picnic area (replace grills and picnic tables, \$5,000)	\$	250,000
44s7(25)Total 1	15 Year Recreation Bond \$	864,000
DESIGN		
Evergreen Cemetery Expansion Design	\$	50,000
Total Ce	metries Design Projects \$	50,000
Traffic Engineering Services-Downtown Area	\$	30,000
Total Str	reet Design/Engineering \$	30,000
44s7(22) Total Five Y	ear Design/Architectural \$	80,000
TECHNOLOGY		
City Replace end user machines (25)	\$	25,000
District w Network Upgrades	\$	30,000
Replace Switches & Wireless Equipment cycle	\$	25,000
Replace Servers (6)	\$	40,000
High Sch Replace 1 Lab (30)	\$	30,000
Install Technology Classrooms Projectors	\$	20,000
Replace Teacher Computers (140)	\$	140,000
ALL Replace Laptops (20) Administ ration (City and School)	\$	40,000

214



IN CITY COUNCIL

Marlborough, MA March 8, 2010

ORDERED:

That the sum of \$864,000 (eight hundred sixty four thousand) dollars be and is hereby appropriated for park reconstruction.

That to meet said appropriations, the Comptroller/Treasurer, with the approval of the Mayor, is hereby authorized to issue bonds or notes of the City of Marlborough in the amount of \$864,000.

Pursuant to the provisions of Chapter 44, Section 7 (25) of the Massachusetts General Laws as amended, each issue of such bonds or notes shall be payable in not more than fifteen (15) years from its date of issue.

2/5



IN CITY COUNCIL

Marlborough, MA March 8, 2010

ORDERED:

That the sum of \$80,000 (eighty thousand) dollars be and is hereby appropriated for engineering and architectural design.

That to meet said appropriations, the Comptroller/Treasurer, with the approval of the Mayor, is hereby authorized to issue bonds or notes of the City of Marlborough in the amount of \$80,000.

Pursuant to the provisions of Chapter 44, Section 7 (22) of the Massachusetts General Laws as amended, each issue of such bonds or notes shall be payable in not more than five (5) years from its date of issue.

216



IN CITY COUNCIL

Marlborough, MA March 8, 2010

ORDERED:

That the sum of \$350,000 (three hundred fifty thousand) dollars be and is hereby appropriated for computer hardware.

That to meet said appropriations, the Comptroller/Treasurer, with the approval of the Mayor, is hereby authorized to issue bonds or notes of the City of Marlborough in the amount of \$ 350,000.

Pursuant to the provisions of Chapter 44, Section 7 (28) of the Massachusetts General Laws as amended, each issue of such bonds or notes shall be payable in not more than ten (10) years from its date of issue.

21;

BUILDING RENOVATION

DPW DPW Site Improvements (Detention Facility, Tanks, Retaining Walls)	\$	600,000
DPW Subtotal Environmental and Site Upgrades	\$	600,000
PUBLIC FACILITIES		
Masonry Freeman DPW	\$ \$	100,000 300,000
Roofing Library	\$	150,000
School Equipment School Equipment	\$	200,000
HVAC High School	\$	1,000,000
Emergency Generator DPW City Hall	\$ \$	30,000 150,000
Doors DPW	\$	50,000
Flooring Middle School	\$	200,000
Walker Building Renovations Walker Building Renovations (50% of costs)	\$	200,000
Subtotal Building Renovation	\$	2,380,000

44S7(3A) Total 20 Year Building Renovation Bond \$ 2,980,000

218



IN CITY COUNCIL

Marlborough, MA March 8, 2010

ORDERED:

That the sum of \$2,980,000 (two million nine hundred eighty thousand) dollars be and is hereby appropriated for building renovations.

That to meet said appropriations, the Comptroller/Treasurer, with the approval of the Mayor, is hereby authorized to issue bonds or notes of the City of Marlborough in the amount of \$2,980,000.

Pursuant to the provisions of Chapter 44, Section 7 (3A) of the Massachusetts General Laws as amended, each issue of such bonds or notes shall be payable in not more than twenty (20) years from its date of issue.

219

EXECTIVE SUMMARY

Total Departmental Request

Total DPW Total Public Facilities Total Police Total Fire Total School Equipment Total Recreation Total Vetrans Total Info Systems Total Code Enforcement	Total Capital Request by Department	******	17,226,000 2,398,000 49,000 63,504 150,000 864,000 17,695 371,994 16,195 21,156,388
Five Year Bonds Ten Year Bonds Fifteen Year Bonds Twenty Year Bonds Thirty Year Bonds Forty Year Bonds	Total Capital Request by Term	\$ \$ \$ \$ \$ \$ \$	1,625,388 10,436,000 864,000 2,980,000 1,535,000 3,716,000 21,156,388
Within Dept Limit Outside Debt Limit	Total Capital Request by Debt Limit	\$ \$ \$	15,705,388 5,451,000 21,156,388



	5 year	10 Year	15 Year	20 Year	30 Year	40 Year				
Bonding FY 10				\$ 2,980,000.00			\$ 21,156,388.00			20211 21/2
FY	City	Clty	City	City	Sewer	Water	PRINC PMT	Balance	INTEREST	TOTAL PMT
12	\$ 541,796.00	\$ 1,304,500.00	\$ 66,461.54	\$ 165,555.56	\$ 54,821.43	\$ 97,789.47	\$ 2,230,924.00	\$ 21,156,388.00	\$ 1,163,601.34	\$ 3,394,525.34
13		\$ 1,304,500.00						\$ 18,925,464.00		
14	\$ 541,796.00	\$ 1,304,500.00	\$ 66,461.54	\$ 165,555.56	\$ 54,821.43	\$ 97,789.47	\$ 2,230,924.00	\$ 16,894,540.00	\$ 834,727.00	\$ 3,065,651.00
15		\$ 1,304,500.00		\$ 165,555.56	\$ 54,821.43	\$ 97,789.47	\$ 1,689,128.00	\$ 14,463,616.00	\$ 723,180.80	\$ 2,412,308.80
16		\$ 1,304,500.00	\$ 66,461.54	\$ 165,555.56	\$ 54,821.43	\$ 97,789.47	\$ 1,689,128.00	\$ 12,774,488.00	\$ 638,724.40	\$ 2,327,852.40
17		\$ 1,304,500.00	\$ 66,461.54	\$ 165,555.56	\$ 54,821.43	\$ 97,789.47	\$ 1,689,128.00	\$ 11,085,359.99	\$ 554,268.00	\$ 2,243,396.00
18		\$ 1,304,500.00	\$ 66,461.54	\$ 165,555.56	\$ 54,821.43	\$ 97,789.47	\$ 1,689,128.00	\$ 9,396,231.99	\$ 469,811.60	\$ 2,158,939.60
19		\$ 1,304,500.00	\$ 66,461.54	\$ 165,555.56	\$ 54,821.43	\$ 97,789.47	\$ 1,689,128.00	\$ 7,707,103.99	\$ 385,355.20	\$ 2,074,483.20
20			\$ 66,461.54	\$ 165,555.56	\$ 54,821.43	\$ 97,789.47	\$ 384,628.00	\$ 6,017,975.89	\$ 300,898.80	\$ 685,526.80
21			\$ 66,461.54	\$ 165,555.56	\$ 54,821.43	\$ 97,789.47	\$ 384,828.00	\$ 5,633,347.98	\$ 281,667.40	\$ 666,295.40
22			\$ 66,461.54	\$ 165,555.56	\$ 54,821.43	\$ 97,789.47	\$ 384,628.00	\$ 5,248,719.98	\$ 262,436.00	\$ 647,064.00
23			\$ 66,461.54	\$ 165,555.56	\$ 54,821.43	\$ 97,789.47	\$ 384,628.00	\$ 4,864,091.98	\$ 243,204.60	\$ 627,832.60
24			\$ 66,461.54	\$ 165,555.56	\$ 54,821.43	\$ 97,789.47	\$ 384,628.00	\$ 4,479,463.97	\$ 223,973.20	\$ 608,601.20
25				\$ 165,555.56	\$ 54,821.43	\$ 97,789.47	\$ 318,166.46	\$ 4,094,835.97	\$ 204,741.80	\$ 522,908.26
26				\$ 165,555.56					\$ 188,833.48	\$ 506,999.94
27				\$ 165,555.56						
28				\$ 165,555.56	· · ·	\$ 97,789.47	\$ 318,166.46			\$ 475,183.29
29				\$ 165,555.56						
30					\$ 54,821.43					
31					\$ 54,821.43					
32					\$ 54,821.43					
33					\$ 54,821.43					
34					\$ 54,821.43					
35 36					\$ 54,821.43					
					\$ 54,821.43					
37 38					\$ 54,821.43					
39					\$ 54,821.43 \$ 54.821.43			· · · ·		
40					\$ 54,821.43					
41						\$ 97,789.47 \$ 97,789.47				
42						\$ 97,789.47 \$ 97,789.47				
43									•	
44						\$ 97,789.47 \$ 97,789.47				
45						\$ 97,789.47 \$ 97,789.47		• • • • • • • • • • • • • • • • • • • •		
40						\$ 97,789.47 \$ 97,789.47				
40						\$ 97,789.47 \$ 97,789.47	•		• • • • •	
48						\$ 97,789.47 \$ 97,789.47				•
49						\$ 97,789.47 \$ 97,789.47				
									J - ₽ - 4,009.47	IU2,070.94

Projected Payment Schedule @ 5.5%

Bond FY 10 \$21,156,388

\$1,625,388.00 **\$**10,436,000.00 **\$**864,000.02 **\$2**,980,000.08 **\$**1,535,000.02 **\$**3,716,000.00

Totals

\$ 21,156,388.11

\$ 9,070,295.59 \$ 30,226,683.70

20

PROPOSED FY 2010 CAPITAL PROJECTS

	PROPOSED FY	2010 CAPIT/	AL PR	ROJECTS	2
ROADWAY WARD 1	RECONSTRUCTION PROJECTS	PCI	EST	IMATED COSTS	
	Wayside Inn Road	77	\$	350,000	Summer 2012
	Wood Road	68	\$	185,000	Fall 2010
	Simpson Road (southerly end)	88	\$	350,000	Fall 2010
			\$	885,000	
WARD 2			. ·	,	
W (10) 2	Berkeley Street (entire length)	65	\$	110,000	Spring 2012
	Gates Ave. (entire length)	52	\$	50,000	Spring 2012
	Greenwood Street (lower)	74	\$	120,000	Spring 2012
	Greendale Street	86	\$	120,000	
	Royce Road	65	\$	185,000	Spring 2012
	Shawmut Avenue	74	s	370,000	Spring 2012
			\$ \$	955,000	opinig 2012
WARD 3			Ψ	335,000	
	Washington Street (remaining portion	on) 69	\$	400,000	Spring 2010
	Bolton Street (Main to Union)	73	\$	840,000	Spring 2011
			\$	1,240,000]
WARD 4					
	Belmont Street (entire length)	62	\$		Spring 2010
	Ferrecchia Drive (entire length)	55	\$	380,000	Summer 2011
	MacQuarrie Drive (entire length)	54	\$	110,000	Summer 2011
	Masciarelli Drive (entire length)	66	\$	95,000	Summer 2011
	Sumner Street (entire length)	65	<u>\$</u>	470,000	Fall 2010
		1	\$	1,066,000	
WARD 5			17		
	Ellis Ave. (entire length)	59	\$	75,000	Summer 2012
	Hudson St (Bolton-Boston Scientific	Dr.) 54	\$	200,000	Summer 2012
	Mountain Ave. (entire length)	28	\$	60,000	Summer 2012
	West Hill Road (entire length)	Varies	<u>\$</u>	500,000	Summer 2012
			\$	835,000	
WARD 6					
	Baldwin Ave. (entire length)	57	\$	190,000	Fall 2012
	Blossum Lane	57	\$	250,000	Fall 2012
	Cortland Drive	53	\$	105,000	Fall 2012
	First Road (entire length)	46	\$	100,000	Fall 2012
	Gano Road	76	\$	120,000	Fall 2012
	Lodi Road (upper)	66	\$	140,000	Fall 2012
	MacIntosh Ave. (?)	75	\$	75,000	Fall 2012
	Russet Lane	51	\$	90,000	Fall 2012
	Summit Ave.	56	\$ \$	230,000	Fall 2012
			\$	1,300,000	
WARD 7	Fontaine Street (entire length)	55	\$	330,000	Fall 2011
	Girard Street (entire length)			135,000	•
	Kosmas Street (entire length)	54	\$		1
		63	\$		Summer 2011
	Maple Terrace (entire length)	33	\$		Fall 2011
	Queens View Road (entire length)	55	\$	110,000	
	Raffaele Road (entire length)	50	\$		Summer 2011
	Richard Road (entire length)	54	\$		Fall 2011
		1	\$	1,610,000	
	S	ubtotal	<u>\$</u>	7.891.000	

<u>OVERLAY</u>

Edinboro Street (Maple St. to Church St.)	Subtotal	\$\$	150,000 150,000	_ Summer 2010
PAVING SCHOOLS				
Freeman School High School (Poirier Drive) Middle School	Subtotal	\$ \$ \$ \$	440,000	Summer 2011 Summer 2010 Summer 2011
CRACK SEALING				
Various Streets	Subtotal	\$ \$	100,000 100,000	_Fall 2010
SIDEWALK CONSTRUCTION AND REPAI	R			
Concord Road (Ghiloni Park to Sudbury St Various Sidewalks	reet) Subtotal	\$ \$ \$	900,000 200,000 1,100,000	Fall 2012
OTHER STREET CONSTRUCTION				
Farm Road (Right-of-Way) East Main Street (Right-of-Way) Maple Street (Right-of-Way) Traffic Engineering Services-Downtown Ar	ea	\$ \$ \$	100,000 60,000 145,000 30,000	Fall 2010
Miles Standish Drainage/Subdrainage (Gir end-water tank)	ard to	\$	145,000	Fall 2011
Elm Street over Millham Brook - Culvert Replacement/Extension		\$	150,000	Summer 2012
Hemenway Street Extension over Brook - (Replacement Old Charter Road - Drainage Improvement		\$ \$		Summer 2012 Summer 2010
Brigham Street - Drainage Improvements (Mill Street) Bolton Street Culvert Replacement	#200 to Subtotal	\$ \$ \$	40,000 150,000 935,000	Summer 2011 Fall 2012

Total Street Maintenance & Construction Projects **<u>\$11,016,000</u>**

222

Road Name				Area (SF)	PCI	Estimated Cost per Area (\$ / SF)	1	IATED COST (\$)
Road Marrie				2115	28	\$ 6.00		20,000
MOUNTAIN AVENUE				2115	20	0.00	Ŷ	20,000
From:	PRESTON ST	To:	DEAD END					
110111.		10.		7582	33	\$ 6.00	\$	50,000
MAPLE TERRACE								
From:	COTTING AV	To:	MAPLE ST					
				3619	46	\$ 6.00	\$	30,000
FIRST ROAD (2)								
From:	BIRCH RD	To:	HILL RD					
				10450	47	\$ 6.00	\$	70,000
NORTHBORO ROAD		-						
From:	BOSTON POST RD	To:	DEAD END	23902	48	\$ 6.00	ć –	150,000
DONALD LYNCH BLVD				25902	40	\$ 0.00	\$	150,000
From:	368' W OF CITY LINE	То:	CITY LINE					
				50608	50	\$ 6.00	\$	310,000
RAFFAELE ROAD								
From:	HOSMER ST	To:	CUL DE SAC					
				13923	51	\$ 6.00	\$	90,000
RUSSET LANE								
From:	CORTLAND ST	To:	BALDWIN AV	.710				
WINTER AVENUE				4719	51	\$ 6.00	\$	30,000
From:	LINCOLN ST	To:	DEAD END					
11011.	Lincoln's l			55874	52	\$ 6.00	\$	340,000
CONCORD ROAD						1	Ť	- · · · · · · ·
From:	HEMENWAY ST EXT	To:	TOWNLINE			1		
				30807	52	\$ 6.00	\$	190,000
FREMONT STREET								
From:	PROSPECT ST	To:	HUDSON ST				-	
				8160	52	\$ 6.00	\$	50,000
GATES AVENUE From:	SAWIN ST	To:	DEAD END			1		
rion.	5AWIN 51	10.	DEAD END	29511	52	\$ 6.00	٢.	180,000
JEFFERSON STREET				25511	52	0.00	,	100,000
From:	HIGHLAND ST	To:	HUDSON ST					
				14828	53	\$ 6.00	\$	90,000
CORTLAND STREET						1	i	
From:	STEVENS ST	To:	BALSWIN AV					
				21270	53	\$ 6.00	\$	130,000
D'AMICO DRIVE	CINA CT	-						
From:	ELM ST	To:	CUL DE SAC	40584	53	é <u>coo</u>	ć	250.000
				40584	55	\$ 6.00	\$	250,000
SUDBURY STREET						1. I I I I I I I I I I I I I I I I I I I	1. ·	

STREET MAINTENANCE AND CONSTRUCTION PROJECTS

200

Deed News				Area (65)	DCI	Estimated Cost per	i	
Road Name				Area (SF) 16011	PCI 53	Area (\$ / SF) \$ 6.00		ATED COST (\$) 100,000
SUSAN ROAD				IBUII	53	\$ 0.00	Ş	100,000
From:	KINGS VIEW RD	To:	RICHARD DR					
				17879	\$3	\$ 6.00	\$	110,000
WEST HILL ROAD								
From:	1S15' W OF MCDONOUGH DR	To:	747' W OF MATHESON DR					
				38115	S4	\$ 6.00	\$	230,000
BIGELOW STREET		*					ł	
From:	DONALD LYNCH BLVD	To:	BERLIN RD	22420	54	\$ 6.00	Ś	140,000
GIRARD STREET				22420	54	5 0.00	2	140,000
From:	MILES STANDISH DR	To:	NAUGLER AVE	1				
				7120	54	\$ 6.00	\$	50,000
HUDSON STREET								
From:	183' SOF FAIRBANKS BLVD	To:	521' W OF BOLTON ST					
				16243	54	\$ 6.00	\$	100,000
MACQUARRIE DRIVE		T						
From:	FERRECCHIA STREET	To:	CUL DE SAC	14013	54	\$ 6.00	\$	90,000
RICHARD DRIVE				14015	94	0.00	2	50,000
From:	160' N OF LAMERT CIR	To:	KINGS VIEW RD					
-				23028	54	\$ 6.00	\$	140,000
TURMAINE STREET								
From:	NAUGLERAV	To:	MILES STANDISH DR				<u>.</u>	
				6952	55	\$ 6.00	\$	50,000
ELIZABETH ROAD From:	TOWNLINE	To:	DEAD END (S)					
		10.		11248	55	\$ 6.00	Ś	70,000
FAIRBANKS aka BOST	ON SCIENTIFIC WAY						, ·	
From:	HUDSON ST	To:	703' N OF HUDSON ST			1		
				51566	55	\$ 6.00	\$	310,000
FERRECCHIA DRIVE		_						
From:	MACQUARRIE DR	To:	NORTHBORO RD EAST	54024	55	\$ 6.00		220.000
FONTAINE STREET				54834	55	\$ 6.00	2	330,000
From:	MILES STANDISH DR	To:	NAUGLER AV					
				18684	SS	\$ 6.00	\$	120,000
HEMENWAY STREET							i I	
From:	SUDBURY RD	To:	BELMORE PL					
				22838	SS	\$ 6.00	\$	140,000
HEMENWAY STREET		Tex	CITO/ LINE					
From:	CONCORD RD	To:	CITY LINE	40851	SS	\$ 6.00	4	250,000
MINEHAN LANE				1,0021	- U U	5 0.00	. .	230,000
From:	SUDBURY RD	To:	HANLON DRIVE			i		

STREET MAINTENANCE AND CONSTRUCTION PROJECTS

224

D				A	DCI	Estimated Cost per	
Road Name			*	Area (SF) 47120	PCI S5	Area (\$ / SF) \$ 6.00	ESTIMATED COST (\$) \$ 290.000
PELITIER STREET				4,120		0.00	- 250,000
From:	SO' W OF HOUDE ST	To:	BIGELOW ST	2			
				23694	\$5	\$ 6.00	\$ 150,000
QUEENS VIEW ROAD		-				1	
From:	KINGS VIEW RD	To:	CUL DE SAC	21584	55	\$ 6.00	\$ 130,000
RICHARD DRIVE				21004	55	0.00	•
From:	MILES STANDISH DR	To:	160' N OF LAMERT CIR				
				22602	\$5	\$ 6.00	\$ 140,000
SHEA DRIVE	DICELOWET	To:				2	
From:	BIGELOW ST	10:	CUL DE SAC	11050	\$5	\$ 6.00	\$ 70,000
WAKEFIELD ROAD							
From:	LAKESHORE DR	To:	DEAD END				
				4807	55	\$ 6.00	\$ 30,000
WEST HILL ROAD From:	458' W OF MCDONOUGH DR	To:	711' W OF MCDONOUGH DR	2 3			
From.		10.		215520	56	\$ 6.00	\$ 1,300,000
HAYES MEMORIAL							
From:	BARTLETT ST	To:	BOSTON POST RD				
JONAS COURT				6187	56	\$ 6.00	\$ 40,000
From:	5PRING ST	To:	DEAD END			9	
				2040	56	\$ 6.00	\$ 20,000
OLD CHARTER ROAD							
From:	OLD CHARTER ROAD	To:	STEVENS ST	-			
SIMMONS STREET				6650	56	\$ 6.00	\$ 40,000
From:	175' W OF MAURICE DR	To:	MAURICE DR	i i			
				30827	56	\$ 6.00	\$ 190,000
SUMMIT AVENUE		_	·····	R 0			
From:	RIDGE RD	To:	HOSMER ST	19798	56	\$ 6.00	\$ 120,000
WINDMILL DRIVE				19/98	20	р b.00	5 120,000
From:	HUDSON ST	To:	DEAD END				
				31395	57	\$ 6.00	\$ 190,000
BALDWIN AVENUE		-					
From:	STEVENS ST	To:	DEAD END	30576	57	\$ 6.00	\$ 190,000
BLOSSOM LANE				50570		5 0.00	2 120,000
From:	RIDGE RD	To:	HOSMER ST				_
				37725	\$7	\$ 6.00	\$ 230,000
BRIMSMEAD STREET		Ter					
From:	MUNROE ST	To:	BOLTON ST				

STREET MAINTENANCE AND CONSTRUCTION PROJECTS

2°2

						Estimated Cost per	1			
Road Name				Area (SF)	PCI	Area (\$ / SF)		IMATED COST (\$)		
COURT STREET				6496	57	\$ 6.00	\$	40,000		
From:	MAIN ST	To:	GRANGER BLVD							
				15656	57	\$ 6.00	\$	100,000		
FLAGG ROAD										
From:	BIGELOW ST	To:	NASHOBA DR				<u> </u>			
				4654	57	\$ 6.00	\$	30,000		
IRVING STREET From:	HOWE ST (N)	To:	HOWE ST (S)							
		10.	10002 51 (5)	49400	57	\$ 6.00	\$	300,000		
KELLEHER STREET							ľ			
From:	CLOVER HILL ST	To:	GIBBS PL							
				28405	57	\$ 6.00	\$	180,000		
NORTH BIGELOW ST		_								
From:	DONALD LYNCH BLVD	To:	CITY LINE	4860	57	\$ 6.00	\$	30,000		
RYAN COURT				4600	57	\$ 0.00	>	50,000		
									ć	0 0 0 0 0 0 0 0 0 0 0 0 0 0 0 0 0 0 0 0
From:	FRANCIS ST	To:	LINCOLN ST						Ş	8,020,000
				13320	57	\$ 6.00	\$	80,000		
SUDBURY STREET		-								
From:	WAYSIDE INN RD	To:	555' N OF WAYSIDE INN RD	3700	58	\$ 6.00	\$	30,000		
BRIARWOOD LANE				3/00	70	\$ 0.00	2	30,000		
From:	HOSMER ST	To:	BRIARWOOD LA							
				29592	58	\$ 6.00	\$	180,000		
BRUCE ROAD						1				
From:	LAKESHORE DR (N)	To:	LAKESHORE DR (S)					60.000		
DAWES ROAD				9044	58	\$ 6.00	\$	60,000		
From:	MCCABE DR	To:	SIMPSON RD							
				8560	58	\$ 6.00	\$	60,000		
HUDSON ST (SB)										
From:	HUDSON ST (N)	To:	HUDSON ST (S)							
				3230	58	\$ 6.00	\$	20,000		
PARKER ROAD		Tai								
From:	LAKESHORE DR	To:	ELIZABETH RD	29601	58	\$ 6.00	ć	180,000		
PROSPECT STREET				25001	10		2	100,000		
From:	LINCOLN ST	To:	MAIN ST			1				
				3488	58	\$ 6.00	\$	30,000		
RAFFAELE ROAD (Y										
From:	RAFFAELE ROAD	To:	HOSMER ST	21222	50	Lt 5.00	-	100.000		
STOW ROAD				31332	58	\$ 6.00	\$	190,000		
From:	ROBERT RD (N)	To:	BEAMAN LA	di d						
				- 2011 Sect			·			

2

STREET MAINTENANCE AND CONSTRUCTION PROJECTS

		SIKEELIMA	INTENANCE AND CONS	INCLION PRO	JIEC12				
						Estimat	ed Cost per		
Road Name				Area (SF)	PCI	Area	9 (\$ / SF)	ESTIM	ATED COST (\$)
		An Annual Annual		47187	58	\$	6.00	\$	290,000
SUDBURY STREET									
From:	CARVER ST	To:	HANLON DR	ļ		1	30		
				7329	59	\$	6.00	\$	50,000
ELLIS AVENUE									
From:	WINTHROP ST	To:	DEAD END						
				21528	60	\$	6.00	\$	130,000
BOUNDARY STREET									
From:	1211' N OF ELM ST	To:	BOSTON POST RD						
		GRAND TOTALS:						¢ q	320,000
		GRAND TUTALS:						2 2	264,000

STREET MAINTENANCE AND CONSTRUCTION PROJECTS

le X



City of Marlborough Office of the Mayor

Nancy E. Gh MAYOR

Krista I. Holmi EXECUTIVE AIDE Katherine M. Kimber EXECUTIVE SECRETARY

140 Main Street Marlborough, Massachusetts 01752 Tel. (508) 460-3770 Facsimile (508) 460-3698 TDD (508) 460-3610

March 18, 2010

Arthur G. Vigeant, President Marlborough City Council City Hall 140 Main Street Marlborough, MA 01752

RE: Sudbury Street Sewer

Honorable President Vigeant and Councilors:

I am resubmitting for your consideration the bond request for the Sudbury Street area sewer expansion project.

I have spoken with Ward 1 City Councilor Joe Delano regarding this issue and respectfully request the opportunity to discuss the merits of this project with the Finance Committee.

As always, please feel free to call with any questions or concerns.

Sincerely,

Nancy E. Stevens Mayor

Enclosures



Oity of Marlborough Office of the Mayor

Nancy E. Steven MAYOR

Krisin I. Halmi EXECUTIVE AIDE

140 Main Street Marlborough, Massachusetts 01752 Tel. (508) 460-3770 Facsimile (508) 460-3698 TDD (508) 460-3610

Katherine M. Kimber EXECUTIVE SECRETARY

March 4, 2010

Arthur G. Vigeant, President Marlborough City Council City Hall 140 Main Street Marlborough, MA 01752

RE: Bond Request

Honorable President Vigeant and Councilors:

I am submitting for your approval a bond request in the amount of \$4,000,000.00 for partial construction of the new sewer services in Sudbury Street area.

As you will recall, in FY07 there was an appropriation of \$200,000.00; in FY08 an additional appropriation of \$556,000.00 was made for the planning and design of new sewer service in the Sudbury Street area. This planning has produced the preferred alternative design for this project. At this point, preliminary costs for the entire project are approximately \$9,943,000.00 for the sewer installation construction costs, including pump stations, and depending on the type of roadway reconstruction (i.e., overlay versus a reclaim program). the costs are between \$1,800,000.00 and \$3,000,000.00. The figures on the roadway portion of the costs could change based on potential drainage and wall issues as well as the desire to widen the roadway.

The plan is to phase the construction with phase 1 costs at \$4,000,000.00. I caution that the estimates given for the total project are in "today" costs, and the longer the entire project takes to complete, the higher the total cost for the project.

In addition, the approximate maintenance and operating costs associated the pump stations, including but not limited to electric costs, gas, alarms, telephone, estimated alarm calls and a contingency for materials (i.e. pumps, generators, etc.) is \$8,696.00. not including staff monitoring.

The Engineering department will be available for your deliberation to answer any questions you have regarding this project.

As always, please feel free to call with any questions or concerns.

Sincerel Nancy E. Stevens, Mayor

Enclosure

The Crive of Maribonoush open not discriminate on the basis of race, color indum originices, religion lage an disadyly in employment or the provisions of services



CITY OF MARLBOROUGH

IN CITY COUNCIL

Marlborough, MA February 26, 2010

ORDERED:

That the sum of \$4,000,000 (four million) dollars be and is hereby appropriated for sewer construction.

That to meet said appropriations, the Comptroller/Treasurer, with the approval of the Mayor, is hereby authorized to issue bonds or notes of the City of Marlborough in the amount of \$ 4,000,000.

Pursuant to the provisions of Chapter 44, Section 8 (15) of the Massachusetts General Laws as amended, each issue of such bonds or notes shall be payable in not more than thirty (30) years from its date of issue.

Cost of a \$4,000,000 30 Year Sewer Bond

BAN	Princpal	PMT		Int		Tota	al
Year 1	\$ 2,000,000.00			\$	80,000.00	\$	80,000.00
2	2 \$ 4,000,000.00			\$	160,000.00	\$	160,000.00
Year							
3	\$ 4,000,000.00	\$	142,857.14	\$	160,000.00	\$	302,857.14
4	\$ 3,857,142.86	\$	142,857.14	\$	154,285.71	\$	297,142.86
5	\$ 3,714,285.71	\$	142,857.14	\$	148,571.43	\$	291,428.57
6	\$ 3,571,428.57	\$	142,857.14	\$	142,857.14	\$	285,714.29
7	\$ 3,428,571.43	\$	142,857.14	\$	137,142.86	\$	280,000.00
8	\$ 3,285,714.29	\$	142,857.14	\$	131,428.57	\$	274,285.71
9	\$ 3,142,857.14	\$	142,857.14	\$	125,714.29	\$	268,571.43
10	\$ 3,000,000.00	\$	142,857.14	\$	120,000.00	\$	262,857.14
11	\$ 2,857,142.86	\$	142,857.14	\$	114,285.71	\$	257,142.86
12	\$ 2,714,285.71	\$	142,857.14	\$	108,571.43	\$	251,428.57
13	\$ 2,571,428.57	\$	142,857.14	\$	102,857.14	\$	245,714.29
14	\$ 2,428,571.43	\$	142,857.14	\$	97,142.86	\$	240,000.00
15	\$ 2,285,714.29	\$	142,857.14	\$	91,428.57	\$	234,285.71
16	\$ 2,142,857.14	\$	142,857.14	\$	85,714.29	\$	228,571.43
17	\$ 2,000,000.00	\$	142,857.14	\$	80,000.00	\$	222,857.14
18	\$ 1,857,142.86	\$	142,857.14	\$	74,285.71	\$	217,142.86
19	\$ 1,714,285.71	\$	142,857.14	\$	68,571.43	\$	211,428.57
20	\$ 1,571,428.57	\$	142,857.14	\$	62,857.14	\$	205,714.29
21	\$ 1,428,571.43	\$	142,857.14	\$	57,142.86	\$	200,000.00
22	\$ 1,285,714.29	\$	142,857.14	\$	51,428.57	\$	194,285,71
23	\$ 1,142,857.14	\$	142,857.14	\$	45,714.29	\$	188,571,43
24	\$ 1,000,000.00	\$	142,857.14	\$	40,000.00	\$	182,857.14
25	\$ 857,142.86	\$	142,857.14	\$	34,285.71	\$	177,142.86
26	\$ 714,285.71	\$	142,857.14	\$	28,571.43	\$	171,428.57
27	\$ 571,428.57	\$	142,857.14	\$	22,857.14	\$	165,714.29
28	\$ 428,571.43	\$	142,857.14	\$	17,142.86	\$	160,000.00
29	\$ 285,714.29	\$	142,857.14	\$	11,428.57	\$	154,285.71
30	\$ 142,857.14	\$	142,857.14	\$	5,714.29	\$	148,571.43
Total		\$ 4	1,000,000.00	\$	2,560,000.00	\$	6 560 000 00
	4% Interest is as	•		•	2,000,000.00	Ψ	6,560,000.00

4% Interest is assumed for all payments



City of Marlborough Office of the Mayor

Nancy E. Steven MAYOR

Krisja I. Holmi EXECUTIVE AIDE

140 Main Street Marlborough, Massachusetts 01752 Tel. (508) 460-3770 Facsimile (508) 460-3698 TDD (508) 460-3610

Katherine M. Kimber EXECUTIVE SECRETARY

March 17, 2010

Arthur G. Vigeant, President Marlborough City Council 140 Main Street Marlborough, MA 01752

RE: Reappointments - Conservation Commission

Honorable President Vigeant and Councilors:

I am submitting for your approval the reappointments of Edward Clancy and Dennis Demers to the Conservation Commission.

Upon approval, Mr. Clancy and Mr. Demers will serve three year terms expiring March 5, 2013.

As always, please feel free to call with any questions or concerns.

Sincerely.

Nancy É. Stevens

Mayor



City of Marlborough Office of the Mayor

140 Main Street Marlborough, Massachusetts 01752 Tel. (508) 460-3770 Facsimile (508) 460-3698 TDD (508) 460-3610

Nancy E. Stevens MAYOR

Krista I. Holmi EXECUTIVE AIDE

Katherine M. Kimber EXECUTIVE SECRETARY

March 17, 2010

Arthur G. Vigeant, President Marlborough City Council 140 Main Street Marlborough, MA 01752

RE: Reappointment - Registrar of Voters

Honorable President Vigeant and Councilors:

I am submitting for your approval the reappointment of Linda Clark as Registrar of Voters.

Upon approval, Ms. Clark's term will expire April 1, 2013.

As always, please feel free to call with any questions or concerns.

Sincerely

Nancy E. Stevens Mayor

MAR | 8 2



City of Marlborough Public Facilities Department John L.Gbiloni, Director Andrew J. White, Assistant Director 85 Sawin Street Marlborough, MA 01752 Phone: 508.460.3521 Fax: 508.460.3565

March 16, 2010

Arthur G. Vigeant, President Marlborough City Council City Hall, 140 Main Street Marlborough, MA 01752

Re: Renewal of Lease of former Bigelow School

Dear President Vigeant and Members,

Pursuant to City Council Order N 08-1001774b, the lease authorized by this order, the approval of the Marlborough School Committee and the terms and conditions of said lease, I am requesting your approval to renew the lease of the former Bigelow School, 57 Orchard Street to the Assabet Valley Collaborative for a period of one year from July 1, 2010 to June 30, 2011.

The agenda item of the School Committee for March 9, 2010 is attached as Item 71. This was a favorable vote by the School Committee. I have also attached a copy of the renewal.

You approved the initial lease on June 23, 2008 and the first of four renewals on February 23, 2009. Your approval of the renewal will be sincerely appreciated.

Sincerely,

Jul h. Sheler

John L. Ghiloni Director

cc: Mayor Nancy E. Stevens

ORDERED:

Pursuant to City Council Order No. 08-1001774B authorizing a lease effective July 1, 2008 to the Assabet Valley Collaborative of the former Bigelow School located at 57 Orchard Street, for a one-year term with the option to renew for four additional one-year terms, and the terms and conditions of the original lease, said renewal being the second of four options was approved by the School Committee on March 9, 2010, a copy of which is attached hereto and incorporated herein, said lease is hereby renewed for the one-year term from July 1, 2010 to June 30, 2011 with a three (3%) percent increase in the amount of \$153,985.00 (\$10.30 per square foot), be and is herewith **APPROVED**.

ADOPTED In City Council Order No. 10-

Approved by Mayor Nancy E. Stevens Date:

A TRUE COPY ATTEST:

City Clerk

SCHOOL COMMITTEE

Agenda Item # ____7I

AGENDA ITEM SUMMARY

For School Committee Meeting of March 9, 2010

SUBJECT:

Bigelow School

Listing of Attachments:

None

BACKGROUND:

The School Committee voted to lease the Bigelow School to Assabet Valley Collaborative on June 10, 2008 for a term of one year. The terms of the lease also allow for renewal of four additional one- year periods at the sole discretion of the City of Marlborough. The School Committee authorized the first renewal in February of 2009. This is the second request for the renewal of the lease.

STATUS:

The Assabet Valley Collaborative has requested to lease the building for one additional year from July 1, 2010 to June 30, 2011.

RECOMMENDATION:

That the School Committee approve the renewal of the lease to Assabet Valley Collaborative for an additional year beginning on July 1, 2010 and ending on June 30, 2011 with an increase of 3% above the current rate of \$10.00 per square foot.

Approved by Director of Public Facilities:

Juh Station Mary E. Carlson

Recommended by the Superintendent:

64



Marlborough, Mass. FEBRUARY 23, 2009

Pursuant to City Council Order No. 08-1001774B, the approval of the School Committee which is attached hereto and incorporated herein, and the terms and conditions of the lease to the Assabet Valley Collaborative of the former Bigelow School, 57 Orchard Street, said lease is hereby renewed for a one-year lease from (July 1, 2009 to June 30, 2010) in the amount of \$149,500.00(\$10.00 per square foot), be and is herewith **APPROVED**.

ADOPTED In City Council Order No. 09-1002135

Approved by Mayor Nancy E. Stevens Date: February 27, 2009

A TRUE COPY ATTEST:

City Clerk

nationalgrid

TOWN COPY

March 10, 2010

To the City Council Marlborough, Massachusetts

Council Members:

Enclosed you will find a petition for P.22 & 23 Forest St.(petition# 8104360-2)

Description: National Grid to relocate JO P.22 & 23 Forest St. due to a city road widening project.

If you have any questions regarding this petition please contact Barbara Romasco 508-482-1252.

Thank you for your attention to this matter.

Respectfully your

Kevin Hellmuth Manager of Distribution Design 401-784-7173

KH/br

Enclosures

No. 1353 P. 4

PETITION FOR JOINT POLE RE-LOCATIONS

Hopedale, MA 01747

02/11/10

To the City Council of the City of Marlborough, Massachusetts

MASSACHUSETTS ELECTRIC COMPANY and VERIZON NEW ENGLAND, INC.

request permission to relocate poles, wires, cables and fixtures, including anchors, guys and other such necessary sustaining and protecting fixtures, along and across the following public way or ways:-

Forest St.

National Grid to relocate P.22 and P.23 due to a city road widening project.

Wherefore they ask that they be granted a joint relocation for and permission to erect and maintain poles, wires, cables and fixtures to be placed thereon, together with anchors, guys and other such sustaining and protecting fixtures as they must find necessary, said poles to be located substantially in accordance with the plan filed herewith marked: Plan No. **8104360-2** Dated: **02/08/2010**

Also for permission to lay and maintain underground cables conduits, wires and necessary equipment in the above or intersecting public ways for the purpose of making connections with such poles and buildings as each of said petitioners may desire for distributing purposes.

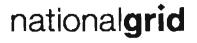
Your petitioners agree to reserve space for one cross arm at a suitable point on each of said poles for the fire, police, telephone and telegraph signal wires belonging to the municipality and used by it exclusively for municipal purposes.

MASSACHUSETTS ELECTRIC COMPANY By:

Manager of Distribution Design

VERIZON NEW ENGLAND, INC.

Manager, R.O.V







March 10, 2010

To the City Council Marlborough, Massachusetts

Council Members:

Enclosed you will find a petition for new P.48 and new intermediate P.47-50 Forest St.(Petition# 8104360-1)

<u>Description:</u> National Grid to install new P.48 and P.47-50 Forest St. due to a city road widening project.

If you have any questions regarding this petition please contact Barbara Romasco 508-482-1252.

Thank you for your attention to this matter.

Respectfully yours,

Kevin Herimuth Manager of Distribution Design 401-784-7173

KH/br

Enclosures

PETITION FOR JOINT OR IDENTICAL POLE LOCATIONS

Hopedale, MA 01747

February 11, 2010

OWN COPY

To the City Council of the City of Marlborough, Massachusetts

MASSACHUSETTS ELECTRIC COMPANY and VERIZON NEW ENGLAND, INC.

request permission to erect and maintain poles and wires to be placed thereon, together with such sustaining and protecting fixtures as said Companies may deem necessary to be owned and used in common by your petitioners, in the following public way or ways:

Forest St.

National Grid to install new P.48 45' +/- west of existing P.48 and install a new intermediate P.47-50 120' +/- west of existing P.47 for the purpose of moving P.48 out of the proposed future road entrance.

Wherefore they pray that after due notice and hearing as provided by law, it be granted joint or identical locations for and permission to erect and maintain poles and wires, together with such sustaining and protecting fixtures as they may find necessary, said poles to be erected substantially in accordance with the plan filed herewith marked: MASSACHUSETTS ELECTRIC COMPANY and VERIZON NEW ENGLAND, INC.

Plan No. 8104360-1 Dated: 02/08/2010

Also for permission to lay and maintain underground laterals, cables and wires in the above or intersecting public ways for the purpose of making connections with such poles and buildings as each of said petitioners may desire for distributing purposes.

Your petitioners agree to reserve space for one cross arm at a suitable point on each of said poles for the fire, police, telephone and telegraph signal wires belonging to the municipality and used by it exclusively for municipal purposes.

MASSACHUSETTS ELECTRIC COMPANY By:

Manager of Distribution Design

VERIZON NEW ENGLAND, INC.

Manager, R.O.W.





nationalgrid

March 10, 2010

To the City Council Marlborough, Massachusetts

Council Members:

Enclosed you will find a petition for Poles 35 and 37 Forest St. (Petition# 8104360)

Description: National Grid to replace and relocate Poles 35 and 37 Forest St. due to a city road widening project.

If you have any questions regarding this petition please contact Barbara Romasco 508-482-1252.

Thank you for your attention to this matter.

Respectfully yours

Kevin Hellmuth Manager of Distribution Design 401-784-7173

KH/br

Enclosures

PETITION FOR JOINT POLE RE-LOCATIONS



Hopedale, MA 01747

[•] February 11, 2010

To the City Council of the City of Marlborough, Massachusetts

MASSACHUSETTS ELECTRIC COMPANY and VERIZON NEW ENGLAND, INC.

request permission to relocate poles, wires, cables and fixtures, including anchors, guys and other such necessary sustaining and protecting fixtures, along and across the following public way or ways:-

Forest St.

National Grid to replace and relocate Poles 35 and 37, 3' +/- from present location to back of sidewalk. This is due to a city road widening project.

Wherefore they ask that they be granted a joint relocation for and permission to erect and maintain poles, wires, cables and fixtures to be placed thereon, together with anchors, guys and other such sustaining and protecting fixtures as they must find necessary, said poles to be located substantially in accordance with the plan filed herewith marked: Plan No. 8104360 Dated: 02/08/2010

Also for permission to lay and maintain underground cables conduits, wires and necessary equipment in the above or intersecting public ways for the purpose of making connections with such poles and buildings as each of said petitioners may desire for distributing purposes.

Your petitioners agree to reserve space for one cross arm at a suitable point on each of said poles for the fire, police, telephone and telegraph signal wires belonging to the municipality and used by it exclusively for municipal purposes.

MASSACHUSETTS ELECTRIC COMPANY

Manager of Distribution Design

VERIZON NEW ENGLAND, INC.

By: Daul & Kneich Manager, R.O.W.

CROWE JOHN G. CROWE ASSOCIATES, INC. Landscape Architecture Civil Engineering 50 Cross Street Phone: (781) 756-0001 jgca@jcrowe.com

Environmental Approvals Environmental Planning Winchester, MA 01890-1257 FAX: (781) 756-0007 www.jcrowe.com

March 18, 2010

Mr. Arthur G. Vigeant, President Marlborough City Council Marlborough City Hall 140 Main Street Marlborough, MA 01752 Tel: (508) 460-3775; Fax: (508) 460-3723

RE: Sewer Connection Permit Boston Scientific Corporation 55 Fairbanks Boulevard (now Boston Scientific Way) and Sassaville Way Marlborough, MA

Ladies and Gentlemen:

On behalf of our client, Boston Scientific Corporation, we respectfully request that the City Council approve an extension of time from June 1, 2010 to December 1, 2011 (18 month extension) for the sewer connection permit for the above referenced property. The sewer connection permit is for a new connection to the existing sewer system for the construction of two new buildings (known as M4 and M5) on the property located at 55 Fairbanks Boulevard (now Boston Scientific Way) and off Sassaville Way in the City of Marlborough. The total expected daily sewage flow from the two proposed buildings is 37,500 GPD.

On June 30, 2004 an Application for a Sewer Connection Permit (with accompanying plans and specifications) was filed with the Marlborough City Council. The permit was approved by the City Council on September 13, 2004 and the application was endorsed by the Marlborough Department of Public Works on October 20, 2004. The Application was then filed with the Commonwealth of Massachusetts Department of Environmental Protection as required by 314 CMR 7.00 et. seq. (at that time). The Commonwealth of Massachusetts Department of Environmental Protection approved the sewer connection permit (#W045553) on June 1, 2005.

The original Marlborough City Council approval of the sewer connection permit contained an 18 month time restriction on the construction of the sewer connection. On February 10, 2006 our firm requested that the time limit for the construction of the sewer connection be extended. On March 27, 2006 the City Council extended the permit time limit for an additional 18 months to September 13, 2007.

On July 20, 2007 our firm requested that the time limit for the construction of the sewer connection be further extended. On September 10, 2007 the City Council extended the permit time limit for an additional 18 months to March 10, 2009.

Mr. Arthur G. Vigeant, President, Marlborough City Council

RE: Sewer Connection Permit, Boston Scientific Corporation

55 Fairbanks Boulevard (now Boston Scientific Way) and Sassaville Way, Marlborough, MA March 18, 2010, Page 2 of 2

On February 6, 2009 our firm requested that the time limit for the construction of the connection of the sewer connection be further extended. On February 23, 2009 the City Council granted an extension of the time limit for construction of the sewer connection to June 1, 2010.

Since purchasing the property in 2004, Boston Scientific Corporation has performed renovation and fit-up work on the existing buildings and has moved various functional groups onto the property. This process is ongoing. Recent corporate events within Boston Scientific and the overall economy will require additional planning for future expansions. Boston Scientific considers the expansion capability of the site extremely important to its future plans and this capability was one of the features that attracted Boston Scientific to the site. Therefore, we respectfully request that the City Council extend the approval of the sewer connection permit for an additional 18 months to December 1, 2011.

Please note that although the State Sewer Connection Permit granted by the Massachusetts Department of Environmental Protection (MADEP) will expire on June 1, 2010, however, an extension of that approval is not necessary. Regulatory changes made to 314 CMR 7.00 et. seq. (effective as of January 2007) no longer require MADEP approval for certain sewer connections (ordinary sanitary sewage such as the sewage from the two proposed office buildings) with daily flows less than 50,000 gallons (the total expected daily sewage flow from the two proposed buildings is 37,500 gallons).

Our firm and our client would be pleased to meet with the City Council at your convenience to review the requested extension and discuss the details of the project. Please advise us of the date and time you wish us to meet with you.

If you have any questions regarding this matter or should you require any additional information, please do not hesitate to call.

Very truly yours,

JOHN G. CROWE ASSOCIATES, INC.

Willin a.

William A. Jones

Mr. Ronald M. LaFreniere, P.E., Commissioner of Public Works, Marlborough DPW
Mr. Doran W. Crouse, Assistant Commissioner of Public Works, Marlborough DPW
Mr. James Manganello, Boston Scientific Corporation
Mr. Roy Barker, Boston Scientific Corporation



103

Marlborough, Mass., FEBRUARY 23, 2009

ORDERED:

That the extension of time for a sewer connection permit for Boston Scientific Corporation, 55 Fairbanks Boulevard, to June 1, 2010, be and is herewith APPROVED.

ADOPTED In City Council Order No. 09-1002136 X-04-100564, 06-1001093

Approved by Mayor Nancy E. Stevens Date: February 27, 2009

A TRUE COP City Clerk ATTEST:

ADOPTED



104

Marlborough, Mass. _____ SEPTEMBER 10, 2007

ORDERED:

That the communication from Boston Scientific Corporation requesting extension of time for Sewer Connection Permit, 55 Boston Scientific Way – Mayor to provide sewer extension impact on TIF, be and is herewith **APPROVED**.

ADOPTED In City Council Order No 06-1001093B X 04-100564

Approved by Mayor Nancy E. Stevens Date: September 14, 2007

A TRUE COPY City Clerk ATTEST:



Marlborough, Mass.,-

MARCH 27, 2006 20

ORDERED:

That the request of John G. Crowe Associates, Inc., for an extension of time for the sewer connection permit for Boston Scientific Corporation, 55 Fairbanks Boulevard, be and is herewith APPROVED for a period of eighteen months, subject to other conditions previously adopted, as recommended by the Public Services Committee.

ADOPTED In City Council Order No. 06100-1093A Adopted March 27, 2006

Approved by Mayor Nancy E. Stevens Date: April 3, 2006

Byrable A TRUE CO City Clerk ATTEST:



SEPTEMBER 13, 2004 Marlborough, Mass.,



That the application of Boston Scientific, 55 Fairbanks Blvd for a Sewer Connection Permit be and is herewith APPROVED with the following conditions:

- 1) Permit is for 37,500 gallons per day,
- 2) Permit shall lapse if connection is not made within 18 (eighteen) months after date of final approval,
- 3) If total volume is not needed, surplus will be returned to the City.

ADOPTED In City Council Order No. 04-100564A Adopted September 13, 2004

Approved by Mayor Dennis C. Hunt Date: September 22, 2004

Jeynolds A TRUE COPY may ATTEST: City Clerk



MITT ROMNEY Governor

KERRY HEALEY Lieutenant Governor COMMONWEALTH OF MASSACHUSETTS EXECUTIVE OFFICE OF ENVIRONMENTAL AFFAIRS DEPARTMENT OF ENVIRONMENTAL PROTECTION Central Regional Office, 627 Main Street, Worcester, MA 01608

RECEIVED JOHN G. CROWE ASSOC.

ELLEN ROY HERZFELDER Secretary

ROBERT W. GOLLEDGE, Jr. Commissioner

Robert W. MacIntyre Boston Scientific Place Natick, MA 01760-1537

> RE: MARLBOROUGH-BRPWP14-W045553 314 CMR 7.00 – Connection with Pump Station Boston Scientific – Final Permit

Dear Mr. MacIntyre:

The Department has completed its review of your application for a sewer connection with pump station to service 500,000 square feet of office and research complex (M4 and M5) off Fairbanks Boulevard in Marlborough. The complex will generate up to 37,500 gpd of wastewater to be discharged through an existing sewer on lot 3 to the municipal sewer system tributary to the City's Easterly WWTF. The public notice was published on January 11, 2005 and a response to the comments was received on May 23, 2005. No comments objecting to the issuance or terms of the permit were received by the Department during the public comment period.

After due public notice, the Department hereby issues the attached final sewer extension permit #W045553. In accordance with 314 CMR 2.08, the permit becomes effective upon issuance. The private ownership requirement has been included as a special condition.

Parties aggrieved by the issuance of this permit are hereby advised of their right to request an Adjudicatory Hearing under the provision of Chapter 30A of the Massachusetts General laws and 314 CMR 1.00 "Rules for the Conduct of Adjudicatory Hearing Proceedings." Unless the person requesting the adjudicatory hearing requests and is granted a stay of the conditions and terms of the permit, the permit shall remain fully effective. If you have any questions you may contact Margo Webber at (508) 767-2738.

Very truly yours,

A Kunball

Robert A. Kimball, P.E. Environmental Engineer V Bureau of Resource Protection

June 1, 2005 Date

This information is available in alternate format. Call Donaid M. Games, ADA Coordinator #1 617-556-1057. http://www.mass.gov/dep = Phone (508) 792-7650 = Fax (508) 792-7621 = TDD # (508) 767-2788

MARLBOROUGH-W045553-Final Permit Page 2

Mvv\w045553fp

Enc.

Cc:

Dana Samuelson, DEP-CERO

Doran Crouse Marlborough DPW 135 Neil Street Marlborough, MA 01752

William Jones John Crowe Associates 385 Concord Ave, Suite 1 Belmont, MA 02478

ŧ



Application for Permit for Sewer System Extension

BRP WP 13, 14, 17, 18, 55

DEP Use Only:

110455

Important: When filling out forms on the computer, use only the tab key to move your cursor - do not use the return key.

If connection is to be made to the MWRA sewerage system, indicate "MWRA" In Item 11.

transmittal form and fee (if applicable) should be submitted to the Boston Office.

If the project includes sewers, pumping stations, force mains, or siphons, construction plans must be submitted with the application.

The original of the transmittal form and this application, signed by the appropriate municipal official, should be submitted along with one copy to the appropriate Regional Office. The signature of the design engineer or other agent will be accepted only if accompanied by a letter of authorization. A copy of the

If additional space is required to properly answer any questions, please attach additional sheets and refer to the attachments in the space provided.

A. Applicant Information

or Connection

1. Name and Address of Applicant:

One Boston Scientific Piace	
Street address	
Natick, MA	01760-1537
City/Town	Zip Code
508-650-8000	
Telephone Number (include area code and extension)	E-mail address (optional)
Name of Sewer System Owner:	the state
City of Marlborough Massachusetts	
Name	· · · · · · · · · · · · · · · · · · ·
City of Marlborough Easterly Wastewater Treatment Facility	
Municipality or Sewer District	
City of Mariborough Department of Public Works	
Department	-

B. Project Information

2. Nun	nber of Residend	ces to be served:	N/A

3. Number of Bedrooms:

BRP WP 13 - 55 • Page 1 of 7

N/A



BRP WP 13, 14, 17, 18, 55

Application for Permit for Sewer System Extension or Connection

DEP Use Only:

 $\mathcal{W}\mathcal{O}$ Permit Number

B. Project Information (Continued)

4. Other establishments to be served:

Name			
55 Fairbanks Boulevard, Marlborough, MA	2.6		
Address	2.4		
Research & Office Bulldings			
Type of Establishment			
500,000 s.f. x 75 gal/1000 s.f./day = 37,500 g	allons/day	1 -	
Design Flow			

).

Address

Name

Type of Establishment

ŧ

Design Flow

5. Design Flow:

Sewage	37,500	
_	Gallons per day	
Industrial Wastes	Insignificant Quantity	· ·
	Gallons per day	
Total	37,500	
	Gallons per day	

6. Location, Length, Size and Capacity of Sewers to be Connected to the existing system (attach sketch):

a.	New on site gravity collection	sewer from Buildings M4 & M5 t	o new pump station
	Name of Street		
	899 feet total	B" CI/PVC	657 GPM
	Length of Sewar	Size of Sewer	Flow Full Capacity
b.	Sewer Forcemain on site, in Name of Street	Fairbanks Boulevard and on Lot	3 to gravity sewer connection
	1285 feet	6" CLDI	528 GPM @ 6 FPS Velocity
	Length of Sewer	Size of Sewer	Flow Full Capacity
C.	New gravity sewer connection	n on Lot 3 from new forcemain to	existing gravity sewer on Lot 3
			898 CDM
	81 feet	<u>8" PVC</u>	828 GPM
	Length of Sewer	Size of Sewer	Flow Full Capacity

BRP WP 13 - 55 • Page 2 of 7



BRP WP 13, 14, 17, 18, 55

Application for Permit for Sewer System Extension or Connection

DEP Use Only:

M04555 Permit Number arlborough Town

1.1.1

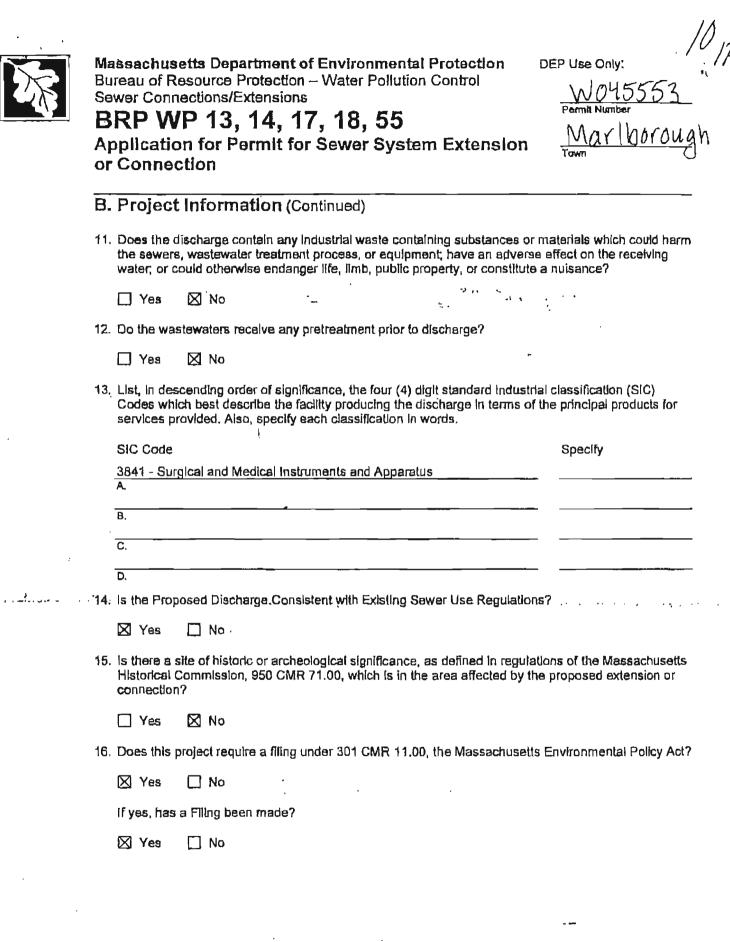
B. Project Information (Continued)

7. Location, Length, Size and Capacity of Pumping Stations to be Connected to the existing system:

	a.	On the 55 Fairba	inks Boulevar	d site 122' north of Bidg. M4 & 20	07' northeast of Bidg. M5
		Pump Station Localit Two (2) independent Number of Pumps		Twenty (20) Horsepower - 6", Pump Size	
	b.	Number of Pumps		Pump Size	Pump Capacity
•	0.	Pump Station Locati	DN	<u>-</u>	
		Number of Pumps		Pump Size	Pump Capacity
8.	transp			ump Stations within the existing s sewer extension of connection to	
	collect standt sewag conne an exi southe to the	ted by new gravity by storage and em ge uphill on site, a ction at the top of sting 8" gravity se easterly and south	v sewers and chergency power cross Falrban the hill. The i wer line. This herly as 8" and arlborough se	osed Buildings on the 55 Fairbar conveyed to a new on-site pump er). The forcemain from the pum ks Boulevard and across Lot 3 to new gravity sewer connection will existing sewer line flows southe 1 10" pipe across other properties wer which is tributary to the City	station (with duplex pumps, p station will conver the a new gravity sewer I flow on Lot 3 and connect to rly, easterly, southerly, in the Addition Hill Office Park
9.	Receiv	ving Wastewater	Freatment Fac	IIIIy; and the trajection of the second	
	Name	•	City of Marib	orough Easterly Wastewater Tre	atment Facility
	Avera	ge Daily Flow	3.2 MGD	· · · · · · · · · · · · · · · · · · ·	
	Deeler	- Flow	Million gallons p	ier day	
	Desigi	n Flow	5.5 MGD Million gallons p	er day	
10.	Does	the discharge con	tain any indus	trial waste?	🛛 Yes 📋 No
	discha discha	arged. For every p arge and any anal	ollutant you li: ytical data in y	low or have reason to believe are st, please indicate its approximat your possession which will suppo as part of this application.	e concentration in the
	Pollut	ant	Co	ncentration	Analytical Data
	None Amou	in any Significant nt			
/02		-			BRP WP 13 - 55 • Page 3 of 7

··· · • • •

÷



wp1355ap.doc • 5/02

BRP WP 13 - 55 • Page 4 of 7



BRP WP 13, 14, 17, 18, 55

DEP Use Only:

Application for Permit for Sewer System Extension or Connection

B. Project Information (Continued)

17. Name and Address of Mass. Registered Professional Engineer Designing Proposed System:

Donald E. Martinage, P.E., P.L.S., c/o Martinage Engineerin	ig Associates, Inc.
Name	
131 Main Street, 3 ⁶⁰ Floor	
Siraet	· · · · · · · · · · · · · · · · · · ·
Reading	. 01867
City/Town	Zip Code
(781) 944-4808	20330
Telephone Number	Mass, P.E. Number

C. Certification

"I certify under penalty of law that this document and all attachments were prepared under my direction or supervision in accordance with a system designed to assure that qualified personnel property gather and evaluate the information submitted. Based on my inquiry of the person or persons who manage the system, or those persons directly responsible for gathering the information, the information submitted is, to

the best of my knowledge and bellef, true accurate, and complete. I am aware that there are significant penallies for submitting false information, including the possibility of fine and imprisonment of knowing violations."

(I will be responsible for publication of public notice of the applicable permit proceedings identified under 314 CMR 2.06(1)(a) through (d).)

D, General Conditions


- 1. General Conditions
 - a. All discharge authorized herein shall be consistent with the terms and conditions of this permit and the approved plans and specifications. The discharge of any wastewater at a level in excess of that identified and authorized by this permit shall constitute a violation of the terms and conditions of this permit. Such a violation may result in the imposition of civil and/or criminal penalties as provided for in Section 42 of the State Act.

b. After notice and opportunity for a hearing, this permit may be modified, suspended, or revoked in whole or in part during its term for cause including, but not limited to, the following:

(1) Violation of any terms or conditions of the permit;

Mr. Robert W. MacIntyre Printed Name of Applicant **Director, Corporate Facilities** Title inhalura of Apolicant

Date Signed





Massachusetts Department of Environmental Protection

Bureau of Resource Protection – Water Pollution Control Sewer Connections/Extensions

DEP Use Only:

W0455 Marlboroud

BRP WP 13, 14, 17, 18, 55 Application for Permit for Sewer System Extension or Connection

D. General Conditions (Continued)

- (2) Obtaining a permit by misrepresentation or failure to disclose fully all relevant facts; and
- (3) A change in conditions or the existence of a condition which requires either a temporary or permanent reduction or elimination of the authorized discharge.
- c. In the event of any change in control or ownership of facilities from which the authorized discharges originate, the permittee shall notify the succeeding owner or operator of the existence of this permit by letter, a copy of which shall be forwarded to the Director. Succeeding owners or
- of this permit by letter, a copy of which shall be forwarded to the Director. Succeeding owners or operators shall be bound by all the conditions of this permit, unless and until a new or modified permit is obtained.
- . d. The issuance of this permit does not convey any property rights in either real or personal property, or any exclusive privileges; nor does it authorize or relieve the permittee of any liability for any injury to private property or any invasion of personal rights; nor any infringement of Federal, State, or local laws or regulations; nor does it waive the necessity of obtaining any local assent required by law for the discharge authorized herein.
- e. The provisions of this permit are severable, and the invalidity of any condition or subdivision thereof shall not make vold any other condition or subdivision thereof.
- f. All information and data provided by an applicant or a permittee identifying the nature and frequency of a discharge shall be available to the public without restriction. All other information (other than effluent data) which may be submitted by an applicant in connection with a permit application shall also be available to the public unless the applicant or permittee is able to demonstrate that the disclosure of such information or particular part thereof to the general public would divulge methods or processes entitled to protection as trade secrets in accordance with the provisions of M.G.L. c.21, s.27(7). Where the applicant or permittee is able to so demonstrate, the Director shall treat the information or the particular part (other than effluent data) as confidential and not release. It to any unauthorized person. Such information may be divulged to other officers, employees, or authorized representatives of the Commonwealth or the United States Government concerned with the protection of public water or water supplies.
 - g. Transfer of Permits
 - (1) Any sewer system extension or connection permit authorizing an industrial discharge to a sewer system is only valid for the person to whom it is issued, unless transferred pursuant to 314 CMR 7.13. Such permits shall be automatically transferred to a new permittee if:

A. The current permittee notifies the Director at least 30 days in advance of the proposed transfer date; and

- B. The notice includes a written agreement between the existing and new permittee containing a specific date for transfer of permit responsibility, coverage, and liability between them.
- (2) Any sewer system extension or connection permit not subject to 314 CMR 7.13(1) automatically transfers to a subsequent owner, operator, or occupant.

wp1355ap.doc • 6/02

BRP WP 13 - 55 • Page 6 of 7



DEP Use Only:

W0455 Marlborough Town

BRP WP 13, 14, 17, 18, 55

Application for Permit for Sewer System Extension or Connection

D. General Conditions (continued)

2. Special Conditions

station will be privated NUMA maintained ١

E. Approval Recommended

Signature and Title of appropriate Municipal Official:

Mr. Doran Crouse Printed Name of Official

Assistent Commissioner of Public Works

Tille muse Stonature

508 624-6910 x7103 Phone Number 10/20/04 Date Sloned

DEP Use Only

6-1-05 Date Issued 6-1-05

Effective Date of Permit

Kenbal 0

Regional Sawer Permits Coordinator

City of Marlborough Commonwealth of Massachusetts

M = 9 //



PLANNING BOARD Barbara L. Fenby, Chair Steve Kerrigan, Clerk Philip J. Hodge Edward F. Coveney Clyde L. Johnson Sean N. Fay

Carrie Lizotte, Board Secretary Phone: (508) 460-3769 Fax: (508) 460-3736 Email: CLizotte@marlborough-ma.gov

PLANNING BOARD MINUTES February 22, 2010 7:00 PM

The Planning Board for the City of Mariborough met on Monday, February 22, 2010 in Memorial Hall, 3rd floor, City Hall, Mariborough, MA 01752. Members present: Barbara Fenby, Steven Kerrigan, Phil Hodge, Edward Coveney and Sean Fay. Also present: City Engineer Thomas Cullen.

MINUTES

Meeting Minutes January 25, 2010

On a motion by Mr. Kerrigan, seconded by Mr. Fay it was duly voted:

To accept and file the amended minutes of January 25, 2010.

Meeting Minutes February 22, 2010

On a motion by Mr. Kerrigan, seconded by Mr. Coveney it was duly voted, with Mr. Hodge abstaining:

To accept and file the minutes of February 8, 2010.

CHAIRS BUSINESS

Mrs. Lizotte provided the Subdivision Current Status. Mr. Cullen will review the format and "tweak" what is necessary. Mr. Fay stated that the expiration dates of the members should be added as well.

APPROVAL NOT REQUIRED PLAN

Crowley Drive ANR Submittel

Attorney Arthur Bergeron presented an ANR plan depicting the lot reconfiguration of the Assabet Ridge Ratirement Community and the Metropark Development on Crowley Drive. This new plan shows three new lots and two new parcels as follows:

- Lot 1B with 286,227 S.F. (6.57 AC)
- Lot 2B with 555,306 S.F. (12.75 AC)
- Lot 2A with 304,531 S.F. (6.99 AC)
- Parcel "A" (94,536 S.F.) to be conveyed from Lot 1B to Lot 2B
- Parcel "B" (2,530 S.F.) to be conveyed from Lot 1B to Lot 2B

On a motion by Mr. Kerrigan, seconded by Mr. Coveney it was duly voted:

To accept and refer the proposed plan to the City Engineer for his review and recommendation at the next meeting on Monday, March 8, 2010.

Crowley Drive

Resign ANR

. .

Mr. Bergeron verbally requested a resigning of the ANR plan that was approved in October 2009. Mr. Bergeron stated that he could not find the plan and would have another Mylar produced for signature. Once the plan has been reproduced, he will then take the plan to the City Engineer for confirmation it matched the plan signed in October and Mr. Cullen will then send the plan to Mrs. Lizotte for re-signature.

On a motion by Mr. Kerrigan, seconded by Mr. Fay it was duly voted:

To have Mr. Bergeron submit a written request; Mr. Cullen review and confirm plan and Mr. Kerrigan will re-sign once the plan is confirmed.

PUBLIC HEARING

SUBDIVISION PROGRESS REPORTS

Update from City Engineer

Mr. Cullen stated there were no major updates at this time.

Acre Bridge Estates (Blake Circle)

Subdivision Completion

Through the City Engineers correspondence from October of 2009, the remaining bond amount is \$31,000.00. Mr. Cullen verbally confirmed the amount and stated the subdivision is complete.

On a motion by Mr. Kerrigan, seconded by Mr. Coveney it was duly voted:

To accept and file correspondence from the City Engineer, to reduce the bond from \$31,000.00 to \$0.00 and to change the subdivision status to completed.

Blackhorse Farms, Cider Mill Estates and West Ridge Estates (Fafard Development) Correspondence from Attorney Roelofs

On his client's behalf, Attorney Roelofs responded to the Planning Board's question if the subdivision approvals have "lapsed". Based on Mr. Roelofs interpretation of the City of Marlborough's Subdivision Rules and Regulations he stated that it is his opinion the subdivision approvals have not lapsed. He cited the following in his written correspondence:

• Covenants were executed by the Board and the respective developers in connection with original subdivision approvals.

- Covenants were executed to secure the construction of ways and the installation of municipal services pursuant to M.G.L. c.41, S81U.
- The Convents provided the construction of the ways and municipal services must be completed within 2 years from the date of approval, unless extended by the Board, and the failure to timely complete the work results in or provides a basis for rescission of the approvals.

He also opines that the three subdivisions have been released from the restrictions that were set forth by the respective covenants by monetary performance bonds. He stated that the developers have posted a bond to secure the construction of the ways and the installation of municipal services. He asserts the Board consented to a release of all the lots from the covenants, the covenants and the 2 year construction deadlines set forth in the covenants no longer apply because of the release of the lots by the performance bond. He argued that a 2 year construction deadline applied to the subdivision under the covenants for the subdivision does not apply and has not applied since the Board's release of all the lots from the covenants.

Mr. Roelofs stated that even the 2 year construction deadline set forth in Section III.B.7 of the City of Marlborough's Subdivisions Rules and Regulations is questionable. He cited that nothing in M.G.: c 41 S 81U or even local rules suggested that the failure to meet the deadline would have any impact on the validity of the subdivision approval. As stated by Mr. Roelofs, the only applicable construction deadline to these subdivisions is the 2-year construction deadline set forth in Section III.B.7.a of the City of Marlborough's Subdivisions Rules and Regulations; whether it applies to his clients or the validity of the underlying subdivision approvals.

Mr. Roelofs did state that his client is currently working with the Building and Engineering Officials to identify the remaining work to be completed as well to prioritize a schedule for the completion of work. Once the efforts have progressed, his clients may be submitting a formal extension review request to the Planning Board.

On a motion by Mr. Kerrigan, seconded by Mr. Coveney it was duly voted:

To accept and file the correspondence.

Mr. Cullen told the Planning Board that the meeting on February 18, 2010 was attended by himself, Dick Baldelli, Stephen Reid, Donald Rider, Carrie Lizotte, and Sean Fay and from Fafard Development Harry Mack along with Donald Seaberg. Mr. Cullen stated that he felt the developer understood his points and the developers understood the importance of open communication.

Mr. Rider stated that the two attorneys have not come to a consensus and it was his understanding from the meeting that the developers would submit a request for an extension of the subdivision approval.

Mr. Fay said to Mr. Roelofs that his interpretation of the City of Marlborough's Rules and Regulations is incorrect, that his interpretation of the applicable two year language is too restrictive, and that a developer has an affirmative obligation to request an extension and that there is a significant difference in a developer agreeing to seek an extension voluntarily and a developer acknowledging that there is an affirmative obligation to do so. Mr. Fay also stated that the 2 year reference in the Planning Board's rules and regulations, interpreted properly, is a condition precedent to the sufficiency of the form of security selected by the developer, and the expiration of this two year period without a proper extension, and the developer's apparent unwillingness to acknowledge this affirmative obligation calls the sufficiency of the security into question. Mr. Fay also raised the issue with other members of the Board that if the Board accepts Mr. Roelofs' interpretation of the applicable rules and regulations, whether the Board had an affirmative obligation to take the bond. If the developer does not acknowledge its affirmative

obligations, the public's interest is at risk. Mr. Roelofs stated he was responding to the September 30, 2009 letter sent from the Planning Board.

Mr. Fay then explained that is normal procedure for developers to come and request and extension before the two year expiration date. Mr. Fay stated that if the developer's had come in on schedule as required, many of the recent issues could have been addressed.

Mr. Roelofs stated that his clients are willing to come in to request an extension but not to concede an extension is required. His reasoning was that if his clients submitted a request, the Planning Board denying because of the question of subdivision approvals.

Dr. Fenby stated that she is concerned with Mr. Roelofs opinion that an extension is not necessary and disagreed with his conclusion.

On a motion by Mr. Kerrigan, seconded by Mr. Fay it was duly voted:

To asks the developers, city engineer and the city solicitor to continue efforts to identify an amicable solution; place on the agenda for Monday, March 8, 2010.

Mauro Farms (Cook Lane) Extension Request

Martin Loiselle submitted a subdivision completion schedule as well as a request for a two year extension.

On a motion by Mr. Kerrigan, seconded by Mr. Fay it was duly voted:

To table any action until March 8, 2010.

PENDING SUBDIVISION PLANS: Updates and Discussion

PRELIMINARY/ OPEN SPACE SUBDIVISION SUBMITTALS

DEFINITIVE SUBDIVISION SUBMISSIONS

SCENIC ROADS

SIGNS

City Solicitor Correspondence Proposed Amendment

The Planning Board has asked the City Solicitor to review the proposed sign amendment that was originally sent to the City Council in early 2009. However with no action by the Council the propose amendment expired on December 31, 2009. The Planning Board would like to resubmit the amendment to the City Council for their consideration.

The Planning Board would like to further amend to sign ordinance to include the Board as an authority, along with the Building Inspector, to enforce the sign ordinance. After explaining why the board could not be included as an enforcing authority, the City Solicitor presented this draft order for the Planning Board to consider:

BE IT ORDAINED BY THE CITY COUNCIL OF THE CITY OF MARLBOROUGH THAT THE CODE OF THE CITY OF MARLBOROUGH, AS AMENDED, BE FURTHER AMENDED BY AMENDING CHAPTER 163, ENTITLED "SIGNS," AS FOLLOWS:

1. Section 163-2, entitled "Definitions," is hereby amended by adding thereto a definition for the term, "sign contractor," as follows:

<u>SIGN CONTRACTOR</u>: A person, whether doing business as an individual, a sole proprietor, a partnership, a limited liability partnership, a corporation, a limited liability corporation, or any other form of business entity, and including his or her agents, employees, assigns and subcontractors, who erects, alters or relocates a sign for or on behalf of an owner.

2. Section 163-12, entitled "Administration and Penalties," is hereby amended by adding thereto a new paragraph E, entitled "Penalties for Sign Contractor," as follows:

E. <u>PENALTIES FOR SIGN CONTRACTOR</u>

If the Building Inspector or his/her designee determines that a sign contractor has erected, altered or re-located a sign in violation of § 163-3 of this Chapter 163, then, in addition to the remedies provided for in § 163-12.D above as against the sign owner, the Building Inspector or his/her designee may take the following actions as against the sign contractor:

- The Building Inspector or his/her designee may enforce a violation of § 163-3 committed by a sign contractor by assessing a fine of \$100.00. The fine shall be payable to the City of Marlborough, through the City Clerk's office.
- 2. As a non-criminal alternative to the penalty provided in subparagraph 1 above, the Building Inspector or his/her designee may, pursuant to M.G.L. c. 40, § 21D, treat violations of § 163-3 by assessing a non-criminal fine of \$150.00 for a first violation; and (2) a non-criminal fine of \$300.00 for each additional violation of § 163-3. A sign contractor commits a separate offense for each day a violation of § 163-3 continues to exist as solely determined by the Building Inspector or his/her designee.
- 3. In the event that a fine assessed pursuant to sub-paragraphs 1 or 2 above remains unpaid by a sign contractor as of the date when said sign contractor submits any new application for a sign permit, the Building Inspector or his/her designee may deny said application and may continue to so deny for so long as said fine remains unpaid.
- 3. The effective date of these amendments shall be thirty (30) days after their approval.

On a motion by Mr. Kerrigan, seconded by Mr. Coveney it was duly voted:

To accept and file correspondence.

Mr. Fay stated that he had received comments from Mr. Reid, the Building Commissioner, stating that that he wanted to review the proposed changes, and additional changes that could improve the sign ordinance with Ms. Savoie, the City Planner. It was discussed that this proposed amendment was intended only to provide code enforcement with an additional enforcement tool and that it was the consensus of the board that an amendment coming from the board should only address issues that are within the Board's usual subject matter.

On a motion made by Mr. Fay, seconded by Mr. Hodge it was duly voted:

To send the proposed amendment to the sign ordinance to the City Council for their consideration.

INFORMAL DISCUSSION

.

COMMUNICATIONS/CORRESPONDENCE

On a motion by Mr. Kerrigan, seconded by Mr. Coveney, it was duly voted:

To accept all of the items listed under communications and/or correspondence.

On a motion by Mr. Coveney, seconded by Mr. Kerrigan, it was duly voted:

To adjourn at 8:18 p.m.

A TRUE COPY

ATTEST:

Steven Kerrigan, Clerk



CITY OF MARLBOROUGH OFFICE OF TRAFFIC COMMISSION 140 MAIN STREET MARLBOROUGH, MASSACHUSETTS 01752

Traffic Commission

The Regular Meeting of the Traffic Commission was held on Tuesday, January 26, 2010 at 10:05 a.m. in City Council Committee Room, City Hall. Members present: Chairman Police Chief Mark Leonard, Vice Chairman – DPW Commissioner Ronald LaFreniere, Fire Chief David Adams, City Clerk Lisa Thomas, City Planner Nancy Savoie, Also present: City Engineer Thomas Cullen, Asst. Civil Engineer Tim Collins, Captain Tim Naze – MPD, Officer Bordie Wicks – MPD, City Councilor Ed Clancy, Heather Hagerty of New England Event Management, Kelly Mahoney of Reach Out for Schools and Private Citizens Dr. and Mrs. Steven Hoffman. Minutes taken by: Karen Lambert, MPD Records Clerk.

1- Minutes

The minutes of the Traffic Commission meeting of Tuesday, December 22, 2009.

MOTION was made, seconded, duly VOTED: To APPROVE.

2-New Business

2a. Traffic management plan for "Reach Out for Schools" road race on Donald Lynch Blvd., May 2, 2010.

Heather Hagerty presented a quick overview of the race along with a detailed "Traffic Management Plan"- dated 1/26/10. She indicated that her employer. New England Event Management (NEEM), has been hired by Reach Out for Schools to organize this year's race. The plan outlines the course description along with all safety measures they intend to incorporate. Heather said that she has been in touch with Capt. Naze with regard to traffic control and safety. They will be requesting 2 - 3 police details and a lead vehicle with flashing hazard lights (either car or motorcycle). The race is scheduled for Sunday morning, May 2, 2010 at 10:00 am. The Mall opens at 12:00pm. The road will not be closed to regular traffic. Digital Credit Union (DCU) is sponsoring the event. It has been a relatively small race in the past with approximately 100 runners. This year they are hoping to increase to 200 – 225 participants. Heather also requested that the Police provide an "electric sign" one week prior to the race alerting residents and shoppers to possible traffic delays. She also asked if they could borrow cones from the city to create

1

a safe lane for runners on Donald Lynch Blvd. Chief Leonard advised that the Police Dept. does not own an electric sign board but has borrowed one from Hudson and the State in the past. Ron LaFreniere advised that the DPW can consider loaning cones, however, they are "a little dated" and he does not believe we have enough for what NEEM has in mind. It appears that they need at least 200 cones. The Commission went on to further discuss the course itself. Chief Leonard and Commissioner LaFreniere expressed some concerns regarding the intersection of Bigelow and Donald Lynch, as it is an extremely busy area. There was also some concern as to whether there was any big event going on at New England Sports Center that day. Heather stated that she has tried to get in touch with them but has not yet been successful. Further discussion went on about the best way to section off Donald Lynch Blvd. for the safety of the runners. Ron LaFreniere asked if Heather could draw up specific plans (a combination of a map with commentary) with the proposed layout for the runners for him to review. Chief Leonard stated that this certainly all seems manageable and that we would be able to find a way to make it all work. Lastly, the Chief indicated that an insurance rider would also be required. Heather said that USA Track & Field would be providing the insurance binders with the appropriate levels required by the City.

MOTION was made, seconded, duly VOTED to REFER back to Heather at NEEM to draw up the specific plans and forward them to Capt. Naze.

2c) Communication from Councilor, re: Request for stop signs and "Children" signs at several locations in the Baldwin Ave., Cortland St. area.

Dr. Hoffman, resident at 68 Baldwin, presented the situation to the Commission. He stated that there are many children living in this neighborhood and that the kids (including his 8 year old son) get together to play outside after school mostly along Cortland Ave. and Mackintosh Rd. The basic problem is not with the volume of traffic but the speed at which vehicles travel. He relayed a situation where his son came close to being hit by a truck as it made a quick turn from Baldwin onto Courtland. He went to Counselor Clancy for assistance and is now requesting a combination of stop signs and signs that indicate "slow – children at play" etc.

Chief Leonard advised that he can certainly understand Dr. Hoffman's concerns; however, there are specific obstacles involved. He explained that stop signs need to be warranted by the MUTCD – based on such factors as volume, accident data, road layout and site line issues. Stop signs are not put into place for speed control and the City has really tried to stick to these requirements. Also, the Commission is not comfortable with "slow children" signs for several reasons: 1) they provide a false sense of security 2) there is no enforcement behind them 3) people tend to ignore them and 4) the makeup of neighborhoods is constantly changing. The Chief also indicated that this is a "closed neighborhood". It is not an area that is used at a "cut through" to get to "feeder roadways". Ron LaFreniere advised that if the issue is actually internal to the subdivision perhaps it would be better handled in a neighborhood association format with Councilor Clancy as leader. It would be better to get to the core issue as to why there is speeding in such a small area.

Chief Leonard suggested posting the speed board there in the spring to highlight the fact that speed is a concern in the neighborhood. It could be placed in a few strategic spots over a period of time. The Chief asked if there was a specific time of day that could be TRAFFIC COMMISSION

identified for enforcement purposes. Dr. Hoffman said between 3:00 and 5:30pm on weekdays in the good weather and 11 to 4:00pm on the weekends. Dr. Hoffman feels the situation is "an accident waiting to happen". The Chief suggested placing some directed patrols at these specific times in the good weather.

MOTION was made, seconded, duly VOTED to REFER to the POLICE DEPARMENT for placement of the speed board and directed patrols as the weather permits.

2b. Parking restrictions/signage on Lincoln St. @ Cross St.

Engineering received a request from the DPW for the No Parking Regulations at this location so they could replace the No Parking Signs properly. In checking the regulations, Tim Collins found an "overlap". He presented a memo, dated 1/26/10, along with two diagrams – one showing the existing conditions and one with the proposed conditions. The first diagram shows that several areas are designated as both "no parking" and "1 hour parking" areas. Tim has proposed eliminating the 1 hour parking in the overlapping areas and keeping it as a no parking area. Officer Wicks commented that the current signs say "no parking"; however, customers of Bouvier's Pharmacy often park directly in front of the store. He described how dangerous the roadway is at certain times of the day when vehicles are parked on both sides of Lincoln Street., leaving a width of one lane open in the center. At times, the sun drops directly into the eyes of the driver who now can't see approaching vehicles. There is also a school bus stop here. Officer Wicks called this area "a disaster waiting to happen". He said that there is an existing municipal lot directly across the street which has one handicapped spot, however, the crosswalk needs to be repainted and the lot needs some attention. Ron LaFreniere said that the crosswalk can certainly be repainted in the spring. There was further discussion about necessary improvements to the existing lot across the street. He understands Mr. Bouvier's concerns about eliminating parking in front of the Pharmacy, however, citywide concerns need to be taken into account. Perhaps Engineering could put together a list of possible improvements to the lot.

MOTION was made, seconded, duly VOTED to REFER to Chief Leonard to put together the appropriate regulations as outlined in Tim's memo of 1/26/10 (i.e. eliminating the 1 hour parking from the overlapping areas), and to REFER to the DPW for crosswalk painting in the Spring.

2d. Communication from Chris Richard, re: request for blind driveway sign at 494 Pleasant Street.

Tim Collins had taken photos of this location and presented them to the Commission. The photos show the driveway and you can see that the homeowner's view is blocked when backing out. Tim commented that the driveway is wide enough for a vehicle to turn around. Ron LaFreniere advised that this specific area is a state highway and that we can't do anything in this area without the State's permission. It was also noted that the request for a mirror would involve a National Grid pole. A request would need to be made directly to them. It was suggested that Engineering contact Mr. Richard to refer him to the appropriate parties.

MOTION was made, seconded, duly VOTED to REFER to Engineering to contact Mr. Richard with the necessary information.

2e. 2010 Meeting Schedule

The upcoming schedule was reviewed and approved by the Commission.

3-Old Business

÷

3c) High School parking regulations.

Chief Leonard indicated that he has started working on the appropriate regulations.

MOTION was made, seconded, duly VOTED: To TABLE.

3a. Long term oversized vehicle ordinance.

MOTION was made, seconded, duly VOTED: To TABLE.

3b. Municipal off street parking regulation.

MOTION was made, seconded, duly VOTED: To TABLE.

3d. Communication from Kenneth Almeida, re: Four way stop request – Porter Rd. @ Pippen Rd.

MOTION was made, seconded, duly VOTED: To TABLE.

3e. Communication from Jim Joubert, re: Stop signs on Bigelow Street.

MOTION was made, seconded, duly VOTED: To TABLE as traffic counts have not yet been completed.

3f. Traffic Commission rules and regulations update.

MOTION was made, seconded, duly VOTED: To TABLE.

3g. Communication from Kevin Flynn, re: Grant of Authority to enforce traffic regulations at CDA (Community Development Authority) senior housing locations.

MOTION was made, seconded, duly VOTED: To TABLE for now as Tim is still working on this item.

3h. Request for a loading zone for "Furnishing Options" at 66 Mechanic Street.

MOTION was made, seconded, duly VOTED:

TRAFFIC COMMISSION

To REMOVE this item from the agenda.

3i. Request for stop signs on Weed St. at Court St.

Tim Collins said that the stop signs on Court Street are actually not regulated. They are technically "illegal" signs because vehicles are stopping on the crosswalk. He said that based on the location of the existing crosswalks, the correct location for the STOP sign on Court Street (southbound traffic) and a proposed STOP sign on Weed Street (eastbound traffic) would be 30 feet from the intersection since MUTCD requires that STOP line be place 4 feet prior to approaching a crosswalk. The group went on to discuss whether the existing stop signs should be eliminated, if traffic on Court should be notified that Weed Street traffic does not stop or if a 4 way stop should be created. The intersection does not specifically meet the warrants for a 4-way stop, however, Tim read the requirements from the manual and there was a section regarding the "Need to control vehicle/pedestrian conflicts". Ron indicated that a 4 way stop at this location does not seem "outrageous" due to the sightline/visibility situation. The stop signs would look strange because they would be 30 feet from the intersection but they would still cause traffic to stop and proceed slowly through the intersection.

MOTION was made, seconded, duly VOTED to REFER back to ENGINEERING to establish the proper stop sign locations.

3j) Communication from Amy Loveless, re: van parking spaces in front of Senior Center, 240 Main Street.

It was determined that this area needs to be formally regulated and voted upon before restriping can be done. Three regulations need to be established 1) van parking 2) change 2 hour parking to 30 minute parking and 3) a handicapped parking spot on Newton St. Tim Collins will forward the map and specifications to the Chief.

MOTION was made, seconded, duly VOTED to REFER to Chief Leonard to prepare the formal regulations.

That there being no further business of the Traffic Commission held on this date, meeting adjourned at 11:30 a.m.

Respectfully submitted, Karen L. Lambert - Records Clerk, MPD